
Aptos Village Plan





County of Santa Cruz, Planning Department

Adopted February 23, 2010 - Board of Supervisors. Revised: 9/25/2012

Resolution No. 29-2010 Adopted: February 23, 2010	County Staff
Board of Supervisors:	Randall Adams
Tony Campos	Tom Burns
Neal Coonerty	Mark Deming
John Leopold	Steve Guiney
Ellen Pirie	Glenda Hill
Mark Stone	Robin Musitelli
	Sarah Neuse
Recommended for Approval: February 10, 2010	Todd Sexauer
Planning Commission:	Jack Sohriakoff
Albert Aramburu	
Rachel Dann	A Brief History of Aptos Village
Gustavo Gonzalez	Sandy Lydon—Professor Emeritus—Cabrillo College
Steve Kennedy	
Renee Shepherd	<u>Graphics</u>

<u>Community Meeting Design Preferences</u> Thacher and Thompson, Architects

Thacher and Thompson, Architects

Design Charette MIG, Incorporated

TABLE OF CONTENTS

Chapter 1: The Village Overview	1
Chapter 2: Context for Village Plan	.11
CHAPTER 3: THE PLANNING PROCESS	. 15
CHAPTER 4: CORE ELEMENTS OF THE PLAN	. 19
Chapter 5: Infrastructure	. 37
Chapter 6: Design	. 55
CHAPTER 7: CONCLUSION & PLAN IMPLEMENTATION	. 69

This page intentionally left blank

•

TABLE OF FIGURES

FIGURE 1: SUMMARY OF CURRENT USES IN APTOS VILLAGE AREA	1
FIGURE 2: EXISTING DEVELOPMENT MAP	2
FIGURE 3: HISTORIC BUILDINGS AND SITES	10
FIGURE 4: EXISTING PARCEL CONFIGURATIONS	14
FIGURE 5: PROPOSED LAND USES	19
FIGURE 6: PLAN AREAS	20
FIGURE 7: CROSS-SECTION PROPOSED EAST WEST STREET	25
FIGURE 8: VILLAGE COMMON (CONCEPTUAL)	26
FIGURE 9: ACTIVE PUBLIC RECREATION USE AREA	28
FIGURE 10: NISENE MARKS GATEWAY	29
FIGURE 11: KEY FEATURES	30
FIGURE 12: VILLAGE CORE DEVELOPMENT POTENTIAL	35
FIGURE 13: CROSS-SECTION SOQUEL DRIVE IMPROVEMENTS	39
FIGURE 14: TRAFFIC IMPROVEMENTS, NEW ROADWAYS, INTERSECTIONS, SIGNALS	40
FIGURE 15: EXISTING SIDEWALKS	43
FIGURE 16: PROPOSED SIDEWALKS	44

TABLE OF FIGURES (CONTINUED)

FIGURE 17:	Existing Bike Lanes	45
FIGURE 18:	BUS AND RAILROAD OPTIONS	46
FIGURE 19:	Existing Parking	50
FIGURE 20:	EXISTING STORM DRAINS	51
FIGURE 21:	PROPOSED STORM DRAINS	52
FIGURE 22:	SIGNS	57
FIGURE 23:	MAP OF VILLAGE WITH KEY FEATURES AND DEVELOPMENT POTENTIAL	60
FIGURE 24:	DESCRIPTION OF DEVELOPMENT POTENTIAL OF SITES	61
FIGURE 25:	Dooryards	64
FIGURE 26:	Planting Pockets Along Roadways	65
FIGURE 27:	Arcades	66
FIGURE 28:	UPPER STORY PROJECTIONS	67
FIGURE 29:	STORE FRONTS	68

CHAPTER 1: THE VILLAGE OVERVIEW

INTRODUCTION

Aptos Village, located in the Aptos Planning area within the unincorporated portion of Santa Cruz County, lies about six miles east of the City of Santa Cruz and about eight miles northwest of the City of Watsonville. It is located just north of Highway 1 between the State Park Drive and Rio Del Mar Boulevard interchanges. The Village is 80 feet above the confluence of Aptos and Valencia Creeks and about one-half mile inland from the Monterey Bay.

The surrounding area is mainly developed with residential uses, and the Village serves as the gateway to the 10,000-acre Forest of Nisene Marks State Park. The main access to and from the Village is Soquel Drive, a major east-west arterial that parallels Highway 1. There are both commercial and residential uses to the east and west of the Village, with the major existing commercial development being the Rancho del Mar Shopping Center, just west of the Village.

There are 65 existing parcels within the boundaries of the Aptos Village Plan with a variety of land uses. These parcels range in size from 2,400 square feet to 4 acres. Previous patterns of development are reinforced by the various parcel sizes, especially in the Village Core, with the large parcels behind the Bay View Hotel and Aptos Station reflecting their previous industrial uses related to the lumber and fruit packing industries.

Most of the parcels that lie south of Soquel Drive are either small or have potentially severe development constraints such as steep slopes, riparian corridors, and floodplains.

The small parcels that front on Valencia Street, Bernal Street, and Aptos Street are part of the Hihn subdivision, laid out in the late 1800s for residences. These parcels are mostly developed and have a mix of commercial and residential uses.

Figure 1 below provides an overview of land uses in the area, while Figure 2 provides an illustration of the current development pattern in the Village.

FIGURE 1: SUMMARY OF CURRENT USES IN APTOS VILLAGE AREA (2008)

Category of	Number of uses in	Bldg Area	% of Bldg.
Development	category	Sq. Ft.	Area
Retail	9	25,118	19.0
Office	20	29, 707	22.4
Dining and Hospitality	7	22,799	17.2
Government	3	19,010	14.3
Commercial Service	3	10,158	7.7
Grooming/Fitness	8	6,358	4.8
Subtotal	50	113,150	85.4
Residential	32 units	19,398	14.6
TOTAL	82	132,548	100.0

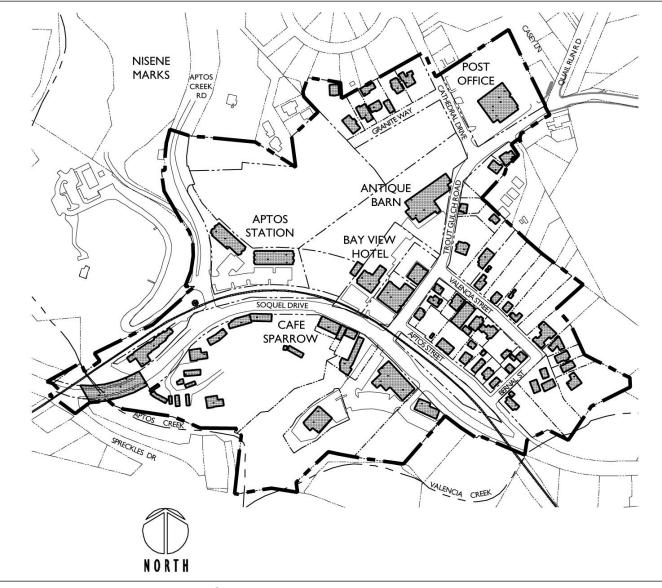


FIGURE 2: EXISTING DEVELOPMENT MAP

VILLAGE PLAN HISTORY

PAST PLANNING EFFORTS

Since 1979, land use in Aptos Village has been governed by the Aptos Village Community Design Framework, a Specific Plan which was originally adopted by the Board of Supervisors on April 17, 1979 and amended on June 18, 1985. The only major new buildings constructed since the late 1960s include the Aptos Station (APN 041-561-01) in 1981, the Founders Title Building (APN 041-042-39) in 1985, and the Appenrodt building (APN 041-042-47) at the southeast corner of Soquel Drive and Post Office Drive in 2006. There were several previous attempts to develop the vacant parcels adjacent to Aptos Station, the Bayview Hotel, and the Hihn apple packing shed (Apple Barn), but for a variety of reasons (including parcel configuration and lack of coordinated planning among all parties regarding development) none of those ever came to fruition.

The Aptos Village Community Design Framework covered an area of about 80 acres, including the area covered by this Village Plan. Even though the Framework covered an area larger than the Village, its primary focus was on future development of the Village core area. Due to the lack of progress over the years following approval of the Framework, members of the community felt that a more detailed plan would encourage the Framework vision to be realized. In addition to updating the Framework and re-evaluating the mix of land uses, it was critical to review parcel configuration and infrastructure planning. Therefore, this Plan, which builds upon the Framework, is structured to provide more clarity to guide possible new development. It is intended that, upon adoption of this Plan by the Board of Supervisors, it will replace the Aptos Village Community Design Framework Specific Plan, focusing on the Village Core area.

SETTING THE STAGE FOR A NEW PLAN

In 2001, the Aptos business community and the County began discussing the possibilities of coordinated development of the vacant parcels in the context of the overall development of Aptos Village. In mid-2002, the County conducted two public meetings to elicit comments from area residents, business owners, and other interested parties about what future development, if any, should occur in the Village.

On a parallel track to that process, the County has, through its Capital Improvement Program (CIP), established a plan for upgrading infrastructure in the Village area. Those efforts will serve to complement the activities called for in this Plan.

HISTORIC ISSUES A BRIEF HISTORY OF APTOS VILLAGE -LINKING SANTA CRUZ COUNTY TOGETHER

On a foggy Sunday morning in May of 1929, two men representing opposite ends of Santa Cruz County met in the middle of the concrete bridge over Aptos Creek and shook hands at the dedication of the bridge. Prohibition required that a bottle of nonalcoholic sparkling apple cider be used in the ceremonial christening. The ceremony emphasized the historic role that Aptos had played as the main transportation connection within Santa Cruz County. Aptos was and is a place where the major transportation elements come together, where highways and railroad snake around and across a daunting natural landscape.

THE DOMINANT GEOGRAPHY-DOS MALOS PASOS

The Aptos Village site is triangle bounded on the north by foothills, on the east by a ravine cut by Valencia Creek and on the west by a steeper canyon carved by Aptos Creek. The two streams meet at the tip of the triangle, join, and flow to Monterey Bay. This junction of the two creeks was such a dominant feature that many early residents believed the name "Aptos" to be an Indian word meaning "the joining of two waters." There is little evidence in early literature to support that definition, however, and as Donald T. Clark notes in his classic *Santa Cruz County Place Names*, the source of the name Aptos is "uncertain."

There is nothing uncertain, however, about the transportation challenge posed by those two canyons, and beginning with that first crossing of the "*dos malos pasos*" Aptos was a challenge for those wishing to travel through it.

THE APTOS TRIBE AND VILLAGE

The prehistoric past of the region is represented by numerous archaeological deposits in Santa Cruz County, and it is doubtless that the ancestors of the historical and present-day Ohlone communities have occupied the county for at least 6,000 years, and likely longer. The Aptos group of Ohlone lived along the shores of Monterey Bay from the present location of Aptos and eastward about half way to the mouth of the Pajaro River. The Aptos peoples were one of four early groups converted at Mission Santa Cruz, but were actually the last of those four nearby groups to be completely absorbed into the mission in 1796. Although they did marry with their neighbors the Cotoni, Sayanta, and Uypi, they were completely mixed together with the Cajastaca people of the Corralitos area. So much mixing occurred within the nuclear family groups that the idea arises that the Aptos and the Cajastaca were a single tribal group (Milliken 1995).

Several early references from the early Spanish explorers and Spanish Missionary records describe the presence of Indians in the Aptos area when a 1769 exploratory land expedition led by Don Gaspar de Portola saw an Indian village at the confluence of the Valencia and Aptos creeks. The Spaniards recorded the site as "Aptos". In 1791, the Santa Cruz Mission was established west of the San Lorenzo River. Indians from the Aptos area were brought into the Mission compound. Records of Father Crespi in 1769, Father Palou in 1774, and the Santa Cruz Mission in 1791 describe the Aptos region, with some mention of the Native Americans who called their area "Aptos". (Brown, 2001). The first recorded contact came in 1774 when the Rivera Expedition encountered residents of the village at Aptos and offered gifts. The accounts mention seven (or eleven) grass huts and a population that added up to the diarists' estimation of a 'medium sized village" (Brown, 2001)

THE SPANISH ERA-1769-1822

The Spanish found traveling across the coastal terrace so "difficult" and "tiresome" that in 1774 they chose the more level and direct route through the Santa Clara Valley connecting Monterey and San Francisco. (Present-day Highway 101.) Santa Cruz and Aptos were on a dead end and the easiest access was by sea. The Indians living in the Aptos area provided most of the converts for the Mission Santa Cruz between 1791 and 1797, and once they were gathered at the mission, except for cattle grazing on the coastal terrace, there is very little activity in Aptos. The road was little traveled, and most access was by sea.

THE CASTRO ERA-1833-1876

In 1833 Rafael Castro, a retired soldier and native of the Villa de Branciforte was awarded a private land grant named Rancho Aptos. The original 4,486 rancho was bounded on the west by Aptos Creek, but in 1840 Castro was granted an additional 2,200 acres extending the boundaries west to Borregas Gulch. Castro built his home on the western bank overlooking Aptos Creek and began raising cattle, shipping the hides off the beach at the mouth of Aptos Creek.

APTOS WHARVES AND THE FIRST APTOS VILLAGE -SHIPPING BY SEA

Rafael Castro took his Rancho Aptos land title papers to the Land Commission in the early 1850s and in 1860 he received confirmation. Even before he had clear title, Castro received numerous offers to sell his property, but he declined, preferring instead to negotiate leases with the various sawyers and loggers who were interested in the redwood trees growing in the canyons to the north. To ship the products coming off his own property and those land grants to the east, in 1850 Castro built a relatively short five hundred-foot wharf just west of the creek mouth and during the next twenty-five years, hides, lumber, flour and agricultural products were shipped out across what became known as Aptos Landing. (Collins 1995)

Castro's wharf inspired a small commercial development at the intersection of the County road and the road to the wharf (presentday Wharf Road and Soquel Drive) while several of Castro's adult children built homes along the road to the west. The wharf was improved and extended in the 1860s and lumber, firewood, and agricultural products were shipped off it to San Francisco.

Meanwhile, efforts to create a dependable crossing of Aptos Creek continued. The first bridge built in 1860 was washed out in the 1862 flood and eventually replaced with a covered wagon bridge.

Finally, in 1872 beset with marital difficulties and declining health, sixty-nine year old Rafael Castro sold the bulk of his property to sugar magnate Claus Spreckels for \$71,900 in gold coin. The Castro era of Aptos Village on the western banks of Aptos creek ended in the 1870s with the coming of Claus Spreckels (1872), the arrival of Frederick Augustus Hihn and incorporation of the Santa Cruz Rail Road (1873) and the death of Rafael Castro (1878).

APTOS VILLAGE MOVES EAST: THE LUMBER ERA-1876-1900

Frederick Augustus Hihn had long held a dream of a dependable trans-county railroad and, as the president of the Santa Cruz Rail Road (incorporated, 1873), he led the construction of a narrow gauge railroad between Santa Cruz and the Southern Pacific Railroad junction south of Watsonville. Claus Spreckels was a major stockholder in Hihn's railroad. All of the construction of the Santa Cruz Rail Road was done by Chinese railroad workers. Their conical shaped hats, quilted blue coats and Cantonese work songs were a regular part of the Santa Cruz County landscape during the 1870s and 1880s.

Seeing the potential for his own properties located up Valencia Creek, Hihn guided the route of the Santa Cruz Rail Road into the Aptos Village site even though it required two trestles compared to an easier route downstream that would need but one. Hihn's bringing of the Santa Cruz Rail Road into the present-day Aptos Village set off a boom the results of which are still visible today.

SALOONS AND HOTELS

Before the Santa Cruz Railroad crossed Aptos Creek into Aptos Village in 1876, there was only one small hotel in Aptos Village, but by 1880 there were three hotels and several saloons. One of those hotels, the Anchor House (present-day Bayview) was built beside the railroad track in 1878 by Basque immigrant, Jose Arano. Aptos historians have counted up to 15 saloons in the area by the mid 1880s, serving the needs of the lumbermen and loggers who came into the forests to the north.

ENTER THE SOUTHERN PACIFIC RAILROAD: THE LUMBER BOOM—1883-1900

Though the 1870s were busy in Aptos, the Santa Cruz Rail Road operated at a loss, and in 1882 was sold at a bankruptcy auction to the Southern Pacific Railroad. The entry of the Southern Pacific into Aptos Village brought the fledgling railroad era to its maturity. Almost immediately after acquiring the narrow gauge Santa Cruz Rail Road, the Southern Pacific announced it would broad gauge the line, and in the fall of 1883, the first standard gauge locomotive made the trip between Santa Cruz and the SP mainline south of Watsonville. Products could be loaded onto a railroad car and shipped directly anywhere in the United States without having to be re-loaded.

THE LOMA PRIETA LUMBER COMPANY-1883

The Southern Pacific Railroad Company then purchased a 7,000acre tract of uncut redwood up in the Aptos Canyon and punched a standard gauge railroad up the canyon to get it. Once the Chinese railroad crew had the first three miles of line built, the largest lumber mill in Santa Cruz County in the 1880s began to send a torrent of lumber, railroad ties, shakes and shingles down into Aptos and out to markets all over California.

THE HIHN VALENCIA MILL-1883-1892

Undaunted by losing the Santa Cruz Rail Road and quite willing to take advantage of the Southern Pacific standard gauge railroad connection in the now bustling Aptos Village, in 1883 Hihn built a medium-sized sawmill in Aptos and began cutting, milling and shipping part of what he estimated to be hundred million board feet of lumber to his lumberyard in Santa Cruz. The following year Chinese crews built a two-mile narrow gauge track into Valencia Canyon, and over the next eight years redwood lumber flowed out of the Valencia down to Aptos Village. Echoing the paths of the two creeks that framed the village, redwood lumber flowed down into Aptos Village and was shipped out to markets all over the Pacific.

During the 1880s and into the early 1890s, Aptos Village was a major transportation hub, the area crisscrossed with railroad lines, a depot, and a turntable. One of the legacies of this era is that the land comprising today's Aptos Village was a puzzle of parcels and rights of way. The many parcels, disparate owners and old railroad rights of way became a formidable barrier to later development of the village.

The closing of Hihn's Valencia Mill in 1893 and the Loma Prieta mill in 1899 marked the decline of the Aptos Lumber Boom. Though there were smaller episodic lumber operations into the twentieth century, in 1893 Hihn shut down his Valencia Mill, and in 1899 the Loma Prieta mill was closed, marking the end of the Aptos Lumber Boom. Smaller episodic lumber operations continued north of the village, but when the Loma Prieta tracks up Aptos Canyon were removed in 1926, the lumber era was over.

THE WAREHOUSE—PRESENT-DAY VILLAGE FAIR

In early 1881, in anticipation of opening up his lumber operations in the Valencia watershed, Hihn purchased 27 acres on the Aptos Village site from the Bernals. He used part of the property as a lumber yard and leased some of it to a local farmer to grow hay. There is evidence that he had a barn on the property by the mid-1880s. A series of recently found Hihn documents leads one to conclude that the main building of the present-day Village Fair (referred to as the Apple Barn in this document) was constructed in 1891.

APTOS VILLAGE: THE APPLE ERA-1900-1959

By the late 1890s, paralleling the agricultural trend going on in the Pajaro Valley, apples became the focus of activities on the Apple Village Site. The same railroad that carried lumber to the far corners of the country now began carrying railroad cars filled with apples. Most of the orchards were located north and east of Aptos Village and Frederick Hihn was one of the leaders of this new Aptos industry.

By the 1920s Aptos was the second most important apple shipping location in Santa Cruz County. Over 90% of the apples shipped in the 1920s came from Watsonville, and though only 5% of the county's apple crop went through Aptos each year, it was enough to create a microcosm of the apple industry in the Aptos Village. Box making, apple packing, an apple dryer and vinegar works were represented in what became a small apple-centered industrial park.

THE LAM-MATTISON DRYER-1905-1940

While Hihn built the first apple dryer in the Aptos Village, it was not as successful as the Lam-Mattison apple dryer founded in 1905. Lam Pon, an immigrant from China, became a partner with Ralph Mattison and their dryer became a landmark in the village. Each fall a large group of Chinese laborers came into the village to work in the dryer, and in later years Filipino laborers were the primary laborers. The Lam family continued its partnership with the Mattisons up to 1940. The last of the Aptos apple packing facilities closed in 1959.

A DIVERSE MULTI-CULTURAL AND MULTI-ETHNIC COMMUNITY

In 1920, the U.S. Census taker went from door to door in the Aptos Village, and the surviving manuscript census shows a diverse population living in and around it. Along with those born in California and elsewhere in the United States, nearby farmers included immigrants from Russia, Germany, Spain, Sweden, Denmark, Portugal (Azores), Ireland and England. There was a crew of Italian loggers up in the Aptos Canyon (with their Chinese cook) along with a small crew of woodchoppers from Japan. Croatian apple farmers lived up along Valencia Creek, and that fall the Chinese apple dryer crew would move in to begin working on some of the apples grown up there.

TRANSPORTATION - IMPROVING THE BRIDGES - THE 1920s

Over the years, as automobiles replaced horse-drawn wagons on county roads, the road bridges at the edges of Aptos Village proved to be too narrow for the ever-increasing automobile speeds. In 1925, Santa Cruz County approved and paid for a realignment on the eastern side of Aptos Village, replacing what heretofore had been a bridge at the end of Valencia Street, rerouting the road to the south and replacing the railroad overcrossing with an undercrossing. Valencia Creek was diverted into a large concrete culvert to allow for the road to cross without building an expensive bridge. That is still the configuration of the Valencia Creek crossing at this writing.

Meanwhile, the approaches at the Aptos Creek road bridge were so abrupt and prone to accidents that by the mid 1920s the first turn was known as the "death curve." In May 1929 a two-lane curved concrete arch replaced the older bridge, and at the dedication representatives from Santa Cruz and Watsonville shook hands at the center of the bridge to signify the unity of the entire county. That bridge continues to be the only western access to the Aptos Village site.

RE-ROUTING HIGHWAY 1-1949

As part of a county-wide effort to straighten and widen the oldfashioned, narrow state Highway 1, in 1949 the State constructed a new throughway that completely by-passed the original Santa Cruz-Watsonville Road and Aptos Village. As a result, the Village slipped into what several old-timers termed "the doldrums." Even the venerable Bayview Hotel closed for a time. The Aptos Village site continued to have the look of an industrial park, but one by one the businesses closed and the buildings grew empty.

APTOS RENAISSANCE: 1962-1979—THE COMING OF CABRILLO COLLEGE

In 1958, Santa Cruz County voters approved the formation of a junior college with the understanding that the site of a new campus would be located somewhere in or near Aptos. Eventually the site committee selected the Porter-Sesnon property located about two miles west of the Aptos Village site. The coming of Cabrillo Junior College campus in 1962 had an immediate effect on the Aptos area. Resurrection Church opened, Rancho del Mar shopping center opened and Soquel Drive was widened between Porter Gulch and State Park Drive. Also in 1962, the old Loma Prieta Lumber Company property up Aptos Canyon was dedicated as the Forest of Nisene Marks State Park. Surrounding residential neighborhoods which had been primarily dedicated to seasonal, vacation homes slowly changed into permanent housing.

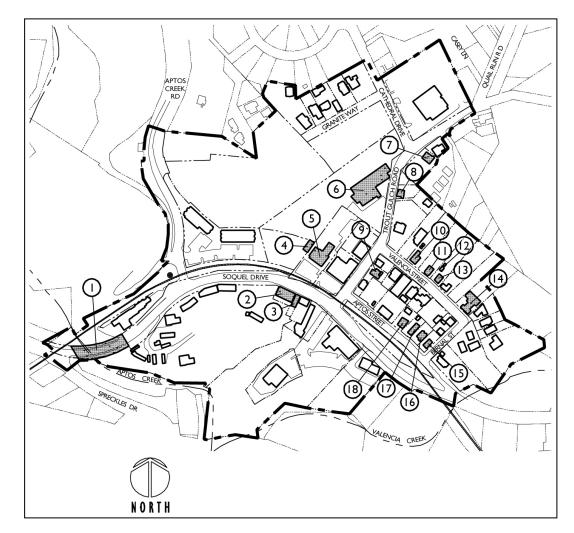
But the Aptos Village site saw few direct effects from this 1960s Aptos renaissance. Many of the older industrial buildings were razed during the 1960s and the lumber-apple industrial history slowly faded away. A strip of older businesses remained on the south side of Soquel Drive, but building activity on the Aptos Village site was sporadic. Efforts to connect with Aptos' history were mostly cosmetic - the naming of the Aptos Station development, for example, in 1974.

Today, there are few visible reminders of Aptos' rich history, save for two notable exceptions: the Apple Barn building representing the lumber and apple industries and the influence of Frederick Augustus Hihn, and the Bayview Hotel, a reminder of the time when Aptos was one of the major redwood labor hubs in Northern California. Perhaps the most visible historical theme is that of transportation - the various pairs of wagon bridge abutments still visible along both Aptos and Valencia Creeks, with Soquel Drive (the old Santa Cruz-Watsonville Road) and the Union Pacific tracks slicing through it all.

HISTORIC RESOURCES

Since the creation of the County's first historic preservation ordinance in the 1970s, a significant number of buildings have been designated as historically significant and have been protected. These buildings add to the character of the Village and County policies require that they be respected by new development in terms of design and scale. The following list contains the sites currently identified in the County's Historic Inventory as historically significant in the Village area, which are illustrated on Figure 3.

- 1. Aptos Creek Bridge Soquel Dr. at Spreckles Dr.
- 2. General Store and Post Office 8040, 8042 Soquel Dr.
- 3. Village House 8044 Soquel Dr.
- 4. Aptos Firehouse/VFW Hall 8037 Soquel Dr.
- 5. Anchor Hotel Bay View 8041 Soquel Dr.
- 6. Apple Barn 417 Trout Gulch Rd.
- 7. 502 Trout Gulch Rd.
- 8. Bonner House 420a Trout Gulch Rd.
- 9. Ray McCawley Real Estate 408 Trout Gulch Rd.
- 10. Hihn Aptos Subdivision 140 Summa Court
- 11. Hihn Aptos Subdivision 140 Summa Court
- 12. Hihn Aptos Subdivision 8059 Valencia Street
- 13. Somerset House 8061 Valencia Street
- 14. Calvary Chapel 8065 Valencia Street
- 15. Hihn Aptos Subdivision 8067 Aptos Street
- 16. Hihn Aptos Subdivision 8065 Aptos Street
- 17. Hihn Aptos Subdivision 8063 Aptos Street
- 18. Twitchell House 8061 Aptos Street



CHAPTER 2: CONTEXT FOR VILLAGE PLAN

GENERAL PLAN CONTEXT

The Village Plan is intended to comply with General Plan Objective 2.24 and specifically with Program "b", which relates to Aptos Village. Objective 2.24 of the General Plan calls for the continued use of:

Village, town, community and specific plans to provide a planning framework to guide future public and private improvements in town centers.... to provide a higher level of planning detail and public involvement; and to promote economic viability, coherent community design and enhancement of the unique characteristics of the village areas.... as focal points for living, working, shopping and visiting.

Program "b" of Objective 2.24 recommends that the County "[r]eview and update the Aptos Village Community Design Framework to develop a more specific plan governing land use, circulation, design, and improvements in the village area."

OPPORTUNITIES FOR CHANGE

UNDERUTILIZED PROPERTIES

As mentioned previously, there are several relatively large vacant parcels in the Village Core. These parcels have remained vacant since the demolition of the apple packing related buildings some 40 years ago. Even the Apple Barn property is underutilized, with only about 25 percent of its area developed with buildings and parking. If more fully developed, these sites could significantly add to the vitality and character of the Village in the future.

MARKET STUDY - COMMERCIAL OPPORTUNITIES

A market study to evaluate the market and financial feasibility of future commercial and residential development in Aptos Village was commissioned by the County and completed by Keyser Marston Associates Inc. in early 2003.

The market study looked first at the Aptos trade area, which the study defined generally as including "all or portions of the communities of Aptos, Seacliff, Rio del Mar, La Selva Beach, and Freedom..." According to the market study "there appears to be sufficient market support for an additional 235,000 square feet of comparison retail, 90,000 square feet of convenience retail and 50,000 square feet of eating and drinking space in the Aptos trade area." The square footages mentioned are net, or leasable, square feet.

The 2003 market study generally described a range of possible mixed- use developments that could occur in the Village to address the market demand. By way of example, they described a mixed-use commercial/housing project that contained 30,000 to 40,000 square feet of retail uses, with office space totaling from 5,000 to 7,500 square feet.

The market study suggests that one of the conditions for success for the Village is to have enough density to create a critical mass and a sufficiently large range of uses to increase pedestrian traffic and business vitality in the overall Village area. While the market study is silent on the precise density needed to create a critical mass and a sufficiently large range of uses to increase Village pedestrian traffic, it states that the density should be significantly above the "typical density" of approximately 25 percent¹.

Insufficient density of development in the Village Core was also noted in an earlier 1989 Aptos Village Market Analysis as a factor in limiting creation of a pedestrian-oriented district. That market analysis suggested a density of 28 to 35 percent would most likely create that critical mass of business activity. Applying the 1989 Market Analysis density range to the Village suggests that available space could provide approximately 54,000 to 67,000 square feet of new commercial development.

MARKET STUDY - HOUSING OPPORTUNITIES

The market study stated that "residential development in the trade area has been primarily targeted to the affluent, younger households newly relocating to the area" and that "nearly all the new residential development in the trade area has been upper-end, luxury single-family executive homes..." Thus the market study reinforced the dubious honor the area has for having some of the highest average and median priced housing in the nation. The Aptos area in particular has some of the highest local housing prices in the County. According to the market study, "[t]here is little doubt that residential product of various types and of various densities...could be successfully marketed at sites in Aptos Village." Further, the study indicates that it is advantageous to include residential uses in a mix with commercial uses because that enhances financial feasibility and vitality of the area.

The market study did not explore the housing potential in the Village to the degree that it did for the commercial potential. However, the study did suggest that residential units could "consist of a mix of market-rate lofts, flats and townhomes. . .in the range of about 900 to 1,500 square feet" and "might total about 50 units." Thus the residential square footage could be in a range of approximately 45,000 to 75,000 square feet, although there was nothing in the market study that specifically limited the number of units or the square footage.

INFRASTRUCTURE CHANGES

A number of infrastructure improvements that have been planned for years in the Aptos Village area are included in the current Capital Improvement Program (CIP) and could be constructed in the next few years, regardless of what happens elsewhere in the Village. It will be critical to coordinate those improvements with other possible changes in the Village.

POSSIBLE CONSTRAINTS TO CHANGE TRAFFIC ISSUES

Soquel Drive/Trout Gulch Road intersection currently operates at level of service (LOS) D during the p.m. peak hour. Soquel

¹ Calculating the building area as a percentage of the land area

Drive/Aptos Creek Road intersection currently operates at LOS E during the p.m. peak hour. Both are currently not providing desirable wait times for motorists.

Appropriate solutions to both existing traffic issues and those created by additional development are addressed in this Plan.

PARCEL CONFIGURATION

There are 65 existing parcels within the boundaries of the Aptos Village Plan. These parcels range in size from 2,400 square feet to 4 acres. Because of their relatively large size and odd parcel configuration, the parcels behind the Bayview Hotel and Aptos Station are not conducive to development on an individual lot-bylot basis.

The rest of the Village is comprised mostly of smaller parcels and is largely built out. The one major exception is the area below the buildings on the south side of Soquel Drive (known as Aptos Hollow). Further environmental analysis of that area will be required to determine what, if any, development potential exists.

Clearly, one desired outcome of this Plan will be a reconfiguration of the Village Core parcel boundaries to allow for coordinated development. Figure 4 illustrates the existing parcel configurations.

INFRASTRUCTURE AND FINANCING

Aside from parcel configuration, the greatest constraint to new development in the Village Core has been identifying the level of infrastructure needed to support new development and the sources

of financing. Those improvements, which would serve both existing and new development, are critical for the successful development and vitality of the Village. Chapter 5 presents a discussion of infrastructure needs and financing.

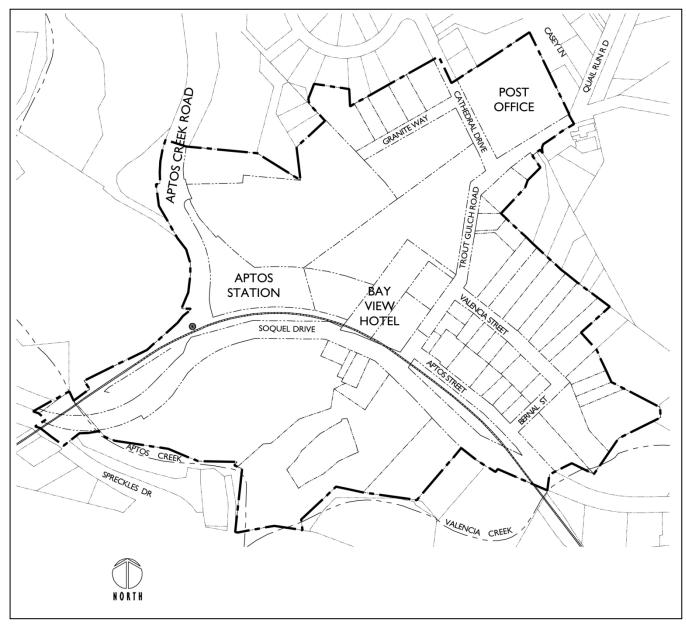


FIGURE 4: EXISTING PARCEL CONFIGURATIONS

CHAPTER 3: THE PLANNING PROCESS

DESIGN CHARETTE

Two initial community meetings were held in late 2002 to discuss the need to update the older Design Framework. In response to positive public input received at those meetings, a community design charette was held at the Valencia School in June 2003. After introductory descriptions of the existing site conditions, opportunities, and constraints, participants were divided into four "Design Teams" to begin the charette process.

COMMON DESIGN CONCEPTS

While each of the four teams generated different design concepts, there were significant parallels among them, as discussed below.

Two major organizing principles were common to all four schemes. Each proposed a community open space surrounded by a variety of mixed-use development with retail, office and residential. The open space, through its size, location and nature of adjoining uses could become a memorable gathering place for the Village and the neighboring community. And, each proposed a pedestrian-friendly, mixed-use, neighborhood street that runs east-west across the site.

Commercial uses were proposed on the ground floor of mixed-use buildings and were located along the new east-west street and around the new community open space. Each concept strengthened the commercial viability of the Village, offering an expanded variety of neighborhood and community-serving retail stores.

New residential developments were proposed on either side of Granite Way, on the sloped hillsides to the north, and on the upper floors of mixed-use development buildings.

Teams shared an interest in providing an information kiosk and entry landmark feature on Aptos Creek Road, which would serve as the gateway to Nisene Marks State Park.

CIRCULATION & PARKING

All teams developed a circulation concept creating a network of streets and pathways, with an extension of either Trout Gulch Road at Cathedral Drive or Valencia Street at Trout Gulch Road, to Aptos Creek Road, serving as the primary vehicular spine. Most charette concepts extended Granite Way and Village Drive to connect with the new east-west road.

Plans emphasized the need to protect existing parking along Soquel Drive, wherever possible. Various suggestions to locate additional parking to meet the existing and new demands were suggested.

All plans suggested that the Village area should be well connected to the nearby community facilities, such as the Forest of Nisene Marks State Park, the Aptos Post Office, Valencia Elementary School, and Rancho del Mar Shopping Center, with pleasant and safe pedestrian and bicycle connections.

IMAGE & CHARACTER

Charette participants strongly favored that the overall image for the area should complement the existing village character. The architectural character of the various buildings should be no more than two to three stories.

Most participants felt that the amount of commercial space should not be inappropriately large, with the idea that the nature and size of shops and stores should be primarily to address the needs of the local community and not of a type that would substantially depend on attracting people from a larger regional area, with associated traffic congestion.

Plans suggested that all new and existing streets in the study area should be tree-lined, with pedestrian-friendly, pleasant, walkable sidewalks. The streetscape character of the new east-west street was visualized as a mixed-use street with primarily retail stores fronting the street. Granite Way would be more of a residential street with single-family homes and townhouses on either side. Aptos Creek Road, serving as the primary access route to the Park, could have rows of trees on either side of the road, park entry features, information kiosk, etc.

A strong visible structure would provide a sense of identity and make the Village memorable. Various possibilities proposed for such a structure include a sculpture in the community open space, park kiosk at the intersection of Soquel Drive and Aptos Creek Road, or an entry feature between the railroad tracks and the Village common.

POST-CHARETTE DISCUSSIONS

Another 10 public meetings were held after the charette, during the fall of 2003. These meetings included smaller committees that refined concepts and general standards for building design, uses, traffic and parking, the Village Common and a skatepark. Finally, a community meeting was held at which attendees wrote and/or drew comments on large conceptual site plans of the Village that were developed from the charette and other meetings. All of the information gathered from the various meetings was then used to develop the vision for the Village Plan.

A progress meeting with the Aptos community was held in February 2008 with additional oral and written comments received from the community.

In addition, 6 neighborhood meetings were held in the fall of 2009 to introduce the draft Plan to the community, elicit comments and answer questions.

THE COMMUNITY VISION

Moving forward with changes in Aptos Village requires a carefully thought out plan and design standards. The design must reflect the community's shared vision for Aptos Village, yet be financially realistic for developers and property owners. Otherwise, it is unlikely that investors will provide the significant investment in infrastructure to make the Plan possible.

As envisioned, Aptos Village will reestablish itself as the civic heart of Aptos. New private and public investments in the Village will create new shopping, commercial services and residential opportunities that meet the needs of residents. Related infrastructure improvements will increase public parking and reduce traffic congestion. A Village Common and network of sidewalks and bikeways will make the Village an attractive and convenient destination for Aptos residents.

Historic buildings will be preserved and/or relocated such that they provide the setting for new buildings and related infrastructure. The Forest of Nisene Marks State Park, Aptos Village County Park, and Aptos and Valencia Creeks will continue to provide a natural boundary around the Village. New buildings and streets will reflect the small town ambiance of the historic Village.

The vision for the Village includes the following key elements:

- A Village Common at the heart of the community.
- A new east-west street to connect Trout Gulch and Aptos Creek Roads.

- A new north-south street connecting Soquel Drive to the new east-west street, intersecting at a Village Common, to provide a face of the new Village Core area to the vehicles and pedestrians using Soquel Drive and to connect the existing Village businesses to the new area.
- Improvement of Aptos Creek Road to become a well announced entrance to Nisene Marks State Park.
- An active public recreational use area such as a skate or bike park.
- New housing developed as a transitional edge to the existing residential neighborhoods, with commercial and mixed commercial and residential uses in the interior of the Village.
- Acknowledgement of the rich history of Aptos Village through the placement of plaques, monuments, and signs that recognize historical uses, events, and people that formed Aptos Village.
- A network of sidewalks making it pleasant to be a pedestrian in the Village.
- Abundant parking, both on and off street, to make shopping convenient. To enhance the Village atmosphere, most off-street parking will be located behind buildings.
- Well-landscaped streets to give the Village a pleasant and inviting ambience.
- A mix of housing, shopping, dining, community services, and employment to make the Village a colorful, friendly place and one that complements the scale of the current Village area.
- A method to protect and encourage a mix of uses in the Hihn Subdivision (east of Trout Gulch Road).
- A way to include the area south of Soquel Drive as a vibrant and integral part of the overall commercial area in the Village.

Turning this vision into a Village Plan required years of additional work to ensure the feasibility of the vision in the context of financial, land use, property owner, and other realities. Planning staff worked with landowners in the Village and technical consultants to address a number of key issues, including identifying required infrastructure, defining how to finance the required infrastructure, and ensuring that there was a fully cooperative understanding among property owners. Additionally, further traffic analysis and historic and archaeological reviews took place. Once those efforts were completed, this Plan was drafted to reflect both the initial community actions and updated financial and technical information.

CHAPTER 4: CORE ELEMENTS OF THE PLAN

The existing Aptos Village area is a mixed-use area, containing retail, office, service commercial, residential and other uses. Future development under this Plan will continue the mixed-use theme, although there will continue to be areas that are distinctly residential and those that are distinctly commercial. As is illustrated in Figure 5, new residential uses will abut the existing residential area along the northern edge of the Village Core. Mixed commercial and residential use will provide a transition from the residential uses to the north to the new commercial and mixed uses in the heart of the Village. Finally, commercial uses will continue in the southern parts of the Village as will a mix of commercial and residential uses in the Hihn subdivision on the eastside of the Village.

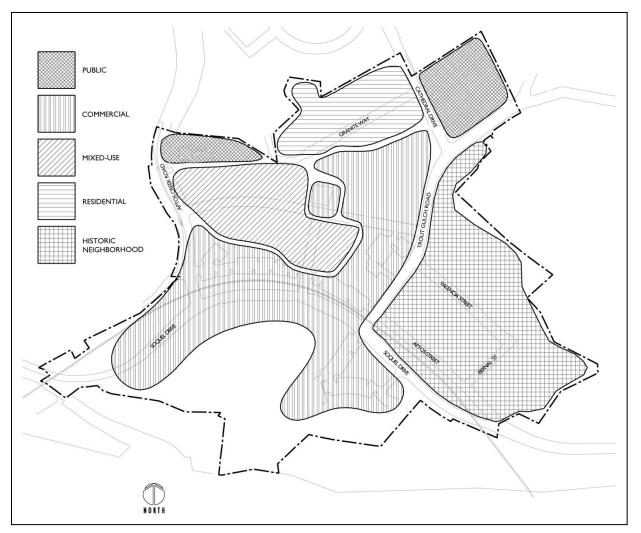


FIGURE 5: PROPOSED LAND USES

PLAN AREAS

This Plan, in replacing the prior Framework, focuses on a smaller area, as is illustrated in Figure 6. Existing streets and the railroad divide the Village into three major areas that provide a convenient structure for discussing future land uses: I) the Hihn subdivision, separated from the rest of the Village by Trout Gulch Road and the railroad tracks; II) the area which lies south of Soquel Drive; and III) the Village Core, which lies north of Soquel Drive and west of Trout Gulch Road. These are illustrated in Figure 6 and discussed in more detail in the following section of the Plan.

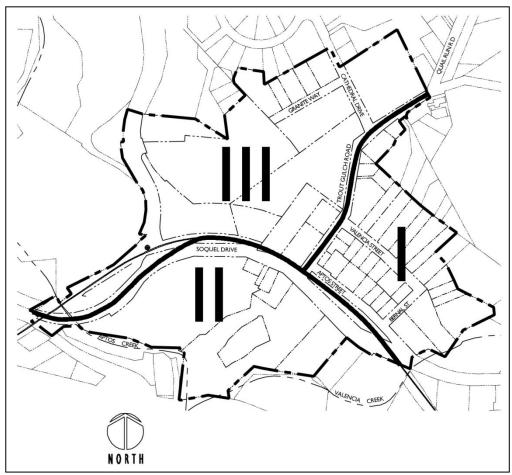


FIGURE 6: PLAN AREAS

- I. Hihn Subdivision
- II. South of Soquel Drive
- III. Village Core

PLAN AREA I: HIHN SUBDIVISION

The Hihn Subdivision lies east of Trout Gulch Road and north of the railroad tracks. The area contains generally small lots with a mix of residential and commercial uses and the largest concentration of historic buildings in the Village with 10 of the 18 designated historic structures in the Village. Additional development potential is limited because the area is mostly built-out and there are challenges in meeting the County Code parking requirements; therefore, required parking for low-intensity commercial uses are relaxed to facilitate commercial vitality of the area.

USES

The intent under this Village Plan is that the Hihn Subdivision area will remain an eclectic mixed-use area allowing stand-alone residential, stand-alone small scale commercial and office uses or mixed uses. The zoning of the area will be changed to promote this variety of uses (see Chapter 7 for proposed zoning.)

PARKING

Residential uses will use the parking standards found in County Code Section 13.10.552.

Commercial uses (except for restaurant or medical office use) will be required to provide 1 space per 300 square feet of gross floor area (excluding areas used only for storage or truck loading.)

Restaurant or medical office uses will be required to meet the parking standards found in County Code Section 13.10.552.

On-street parking in front of businesses on Aptos Street can be counted toward the businesses' required parking spaces.

NEW COMMERICAL/MIXED USE BUILDINGS

New Commercial or mixed-use buildings shall be processed at the same levels of review as buildings in the C-2 zone district.

CHANGE OF USE

Changes of use that do not result in an intensification of commercial use, as defined in County Code Section 13.10.700-I, and do not include new residential uses will be processed as Level I Use Approvals. This allows existing legal conforming and legal nonconforming uses to change to the same or less intensive use even if there is inadequate or no parking on-site. Changes of use resulting in an intensification of commercial use and/or additional residential uses will be processed as Level IV Use Approvals. All Change of Use approvals shall include a condition requiring compliance with the County Code and Aptos Village Plan sign regulations found in Chapter 6.

PLAN AREA II: SOUTH OF SOQUEL DRIVE

Located between Soquel Drive and the Aptos Creek and Valencia Creek ravines, this area is essentially built out with 21 buildings. While there is little development potential, the amount of new commercial uses in this area is not specifically limited in this Plan; impacts of new development will be analyzed on a project-byproject basis, including the provision of adequate parking.

The limited parking in this area will not support significant new development or intensification of commercial use. Therefore, the two keys for the Plan are how to create strong pedestrian and other connections between Areas II and III and how to address the current inconsistency between commercial uses and zoning.

Connectivity to the other Areas will be through prominent pedestrian crossings of Soquel Drive at Aptos Creek Road, the new north-south street and Trout Gulch Road, a new bus stop on the north side of Soquel Drive and consistent signage throughout the three Areas (see Chapter 6 for sign regulations.) The Area will be rezoned to bring the existing uses closer into consistency (see Chapter 7 for proposed zoning).

The only remaining area with additional possible development potential is the "Aptos Hollow" parcel, APN 041-561-06. However, that parcel, most of which lies 40 feet below Soquel Drive, has numerous constraints on new development including flood plain, biotic, and visual issues. Access to and from Soquel Drive to the lower portion of this area is difficult at best because of the steep slopes and the very low angle of intersection of the existing driveway with Soquel Drive. Any new proposed development in the Aptos Hollow will need to be addressed outside the context of this Plan.

USES

The intent of this Plan is to allow only low parking demand, pedestrian-oriented commercial uses in expanded or new buildings on those parcels that cannot provide adequate on-site or off-site indentured parking. Mixed-use development is not allowed unless adequate on-site parking is provided. Parcels that can provide adequate on-site parking may apply for uses allowed in the C-2 zone district.

PARKING

Commercial uses (except for restaurant or medical office use) will be required to provide 1 space per 300 square feet of gross floor area (excluding areas used only for storage or truck loading).

Restaurant or medical office uses will meet the parking standards found in County Code Section 13.10.552.

NEW COMMERICAL BUILDINGS

New Commercial buildings shall be processed using the levels of review identified in the C-2 zone district.

CHANGE OF USE

Changes of use that do not result in an intensification of commercial use, as defined in County Code Section 13.10.700-I, will be processed as Level I Use Approvals. This allows existing legal conforming and legal nonconforming uses to change to the same or less intensive use even if there is inadequate or no parking on-site. Changes of use resulting in an intensification of commercial use shall be processed as Level IV Use Approvals. All Change of Use approvals shall include a condition requiring compliance with the County Code and Aptos Village Plan sign regulations found in Chapter 6.

PLAN AREA III: VILLAGE CORE

The focus of the Village Plan is the Village Core. This approximately 15-acre area lies between Trout Gulch Road and Aptos Creek Road, north of the railroad. This part of the Village has the largest potential for new development and is largely underdeveloped. A total of seven commercial buildings currently exist in the Village Core. Three parcels—totaling almost six acres—are vacant. Another three acres have only about 10% of their land area developed. Plan Area III also includes APN 41-561-04: a parcel located on the north side of Soquel Drive with several commercial uses, including Britannia Arms pub.

The Village Core is adjacent to residential development in the Vista Mar Court area at its northern boundary. This Plan envisions providing a residential transitional area with attached housing between the Village's commercial uses and this Urban Low Residential area to the north.

FRAMEWORK FOR THE VILLAGE CORE

TRAFFIC CIRCULATION

As was discussed during the community design process, the existing circulation system must be supplemented to allow for the expanded development in the Village Core. A new east-west road connecting Trout Gulch Road and Aptos Creek Road is required within the Village Core. In addition, a new street is required to connect Soquel Drive to the new east-west street and lead to the new Village Common. Figure 11 illustrates the location of the new streets. Figure 7 shows a typical cross-section of the new eastwest street.

PLAN FOR VILLAGE COMMON

A common feature of most villages is a public open space near the village center that typically includes a lawn area. This open space can serve a number of functions, including public gatherings, a soft contrast to buildings, and a place to simply lie in the sun, read a book, or otherwise relax and take in the surrounding scene.

It is important to the community that the Village Common be a gathering area for social and civic events, so it needs to be large enough to accommodate those events. As well, the location of the Village Common is critical. It should be centrally located and surrounded with or adjacent to uses that encourage pedestrian traffic.

In order to provide this desirable amenity, the Village Common will need to be an open space area of approximately 10,000 square feet (in comparison, a major league baseball infield is 7,000 square feet in size), including a central lawn area, and shall be located at the intersection of the new east-west and new north-south streets (see Figure 11). The Village Common must be integrated with the uses abutting it, meaning that the uses and building designs shall be complementary to the greenspace. A platform or small stage for performances may be incorporated into the design of the Village Common. At the heart of the Village Core, the Village Common will provide a community focus and multi-use community feature. The Village Common shall be located on private property, but reserved for public use. The construction of the Village Common improvements is entirely the responsibility of the owner of the land on which it is to be constructed. Future property owners will be responsible for providing on-going maintenance of the Village Common. Final design of the Village Common will be reviewed as part of the permits for the surrounding buildings, with maintenance and operational costs carried by businesses in the new buildings.

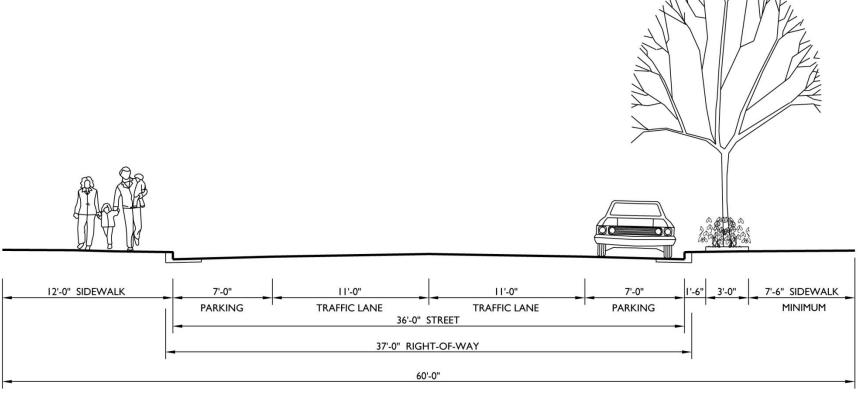
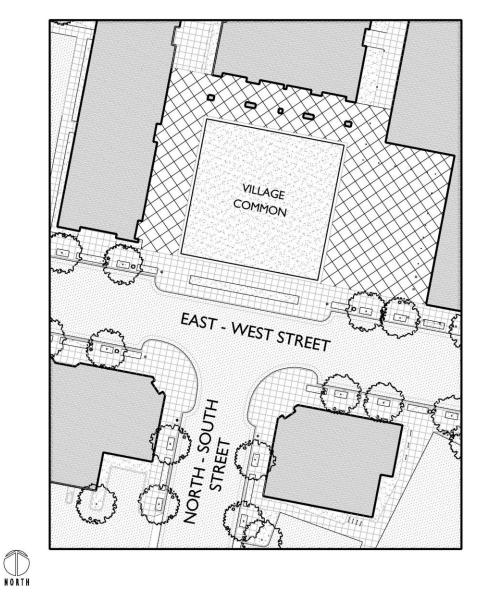


FIGURE 7: CROSS-SECTION PROPOSED EAST WEST STREET



VILLAGE COMMON

SIZE: 10,000 S.F. ±

FIGURE 8: VILLAGE COMMON (CONCEPTUAL)

ACTIVE PUBLIC RECREATIONAL USE AREA

As a result of community desires identified during the public input process, development of an active public recreational use such as a skate or bike park is included at the edge of the Village Core. During the charette discussions, several possible locations for the park were identified. This Plan proposes that the active public recreational use be located at the northwest edge of the Village Core area (see Figure 9). The active public recreational use will be screened from residential areas by landscape planting and appropriately designed for its location. If a skatepark or bike park use is found to be infeasible or undesirable, other public open space/recreational uses may be considered for this area.

It is envisioned that the site will be donated to the County by the landowner, with the County responsible for design, financing and construction of the improvements and operational and maintenance costs. The donation to the County will be credited against the required park in-lieu fees for the new development in the Core area.

NISENE MARKS PARK GATEWAY

Bordering the Village at its northwest is the entrance to the Forest of Nisene Marks State Park. The Park extends back into the hills many miles and includes hiking and biking trails as well as picnic areas and a large area that is managed as wilderness. It is very popular with local residents who use it extensively. The park provides a dramatic change of scenery from the built environment of Aptos, including several different ecosystems. Having the park and its entrance abutting the Village is an asset and requires sensitive treatment of that portion of the Village. The entrance of the park also demands better signage than exists now at Soquel Drive and a more defined entrance.

As part of the development of the Village Core, improved park signage shall be provided near the intersection of Soquel Drive and Aptos Creek Road. In addition, an informational kiosk, benches and complementary infrastructure shall be provided (see Figure 10). While it will not be possible to provide a large parking lot to serve the Park in the Village, a parking area will be made available for park visitors along Aptos Creek Road. The construction of these facilities will be the responsibility of the master developer for the Village Core area.

Figure 11 illustrates a summary of the key features of the Village Plan.

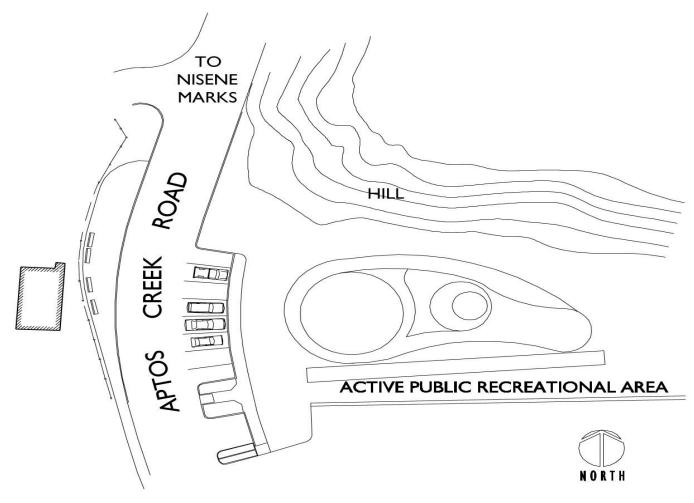


FIGURE 9: ACTIVE PUBLIC RECREATION USE AREA

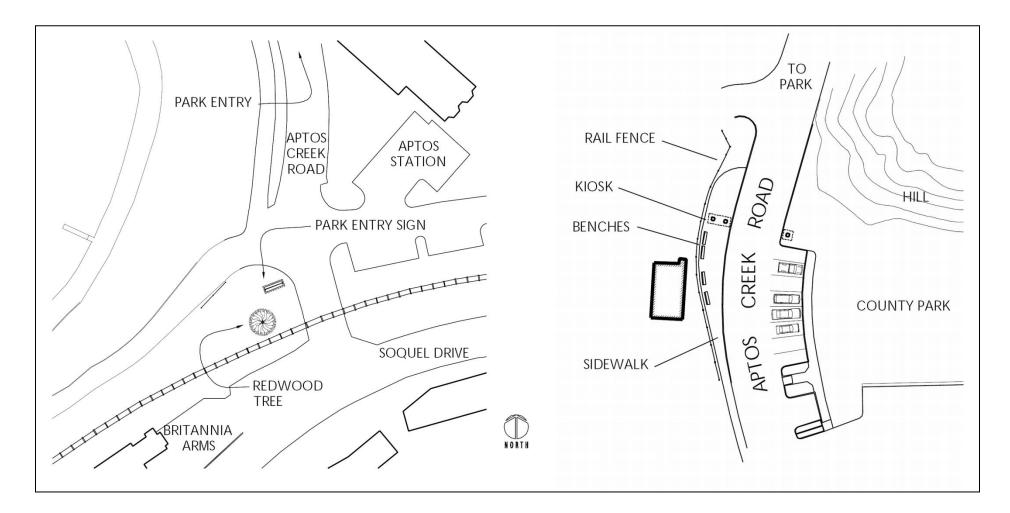


FIGURE 10: NISENE MARKS GATEWAY

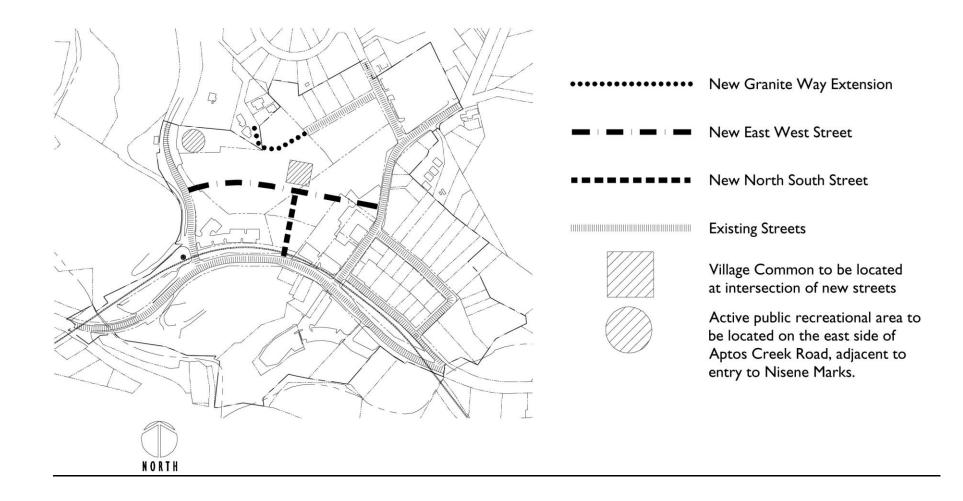


FIGURE 11: KEY FEATURES

PARCEL RECONFIGURATION

Parcel reconfiguration of the majority of the Village Core will be necessary to facilitate the implementation of the Village Plan, including the creation of the new east-west and north-south streets. Development proposals in the past have not moved beyond the application stage in part because the proposals attempted to fit the development into a single parcel, without regard to what might occur on adjoining parcels. Therefore, the parcels in the Village Core area must be reconfigured to provide frontage on the new streets as part of the implementation of the Plan.

LAND USES & INTENSITIES

The Keyser Marston market study, mentioned earlier, concluded that there was a strong economic basis for expanding both commercial and residential land uses in the core of the Village. In order to find the right combination of land uses, it is critical to balance a number of factors, including:

- Providing enough square footage to attract the right range of businesses and create a strong pedestrian element;
- Limiting the square footage so that traffic impacts can be mitigated to reasonable levels;
- Providing enough square footage of uses (commercial and residential) to be able to financially support the substantial infrastructure needed to be constructed in the area; and
- Defining the proper scale of development that fits into the character of the Village.

Any change in land uses in the Village will need to address traffic and other infrastructure impacts. It is also important to achieve a critical mass of activity to create the vitality needed for the economic success for future businesses in the area. While these factors are critical, it is equally important to establish a scale of development that complements and does not overwhelm the character of the Village.

A number of traffic studies have been conducted over the years in the area. The most recent, completed in 2008 and updated in 2009, analyzed potential development of 75,000 gross square feet of neighborhood commercial and 63 residential units. This revised traffic study found that the greatest number of trips—about 320 would occur in the weekday evening peak hour (existing p.m. volume on Soquel Drive is about 1440). The mitigations that would be required to reduce impacts from the additional number of trips to an acceptable level include the following:

- The installation of new traffic signals at the Soquel Drive-Trout Gulch intersection (currently needed for existing traffic), including a left-turn lane on westbound Soquel Drive at Post Office Drive;
- Installation of new traffic signals at the Soquel Drive-Aptos Creek Road intersection, including a left-turn lane (currently needed for existing traffic) on eastbound Soquel Drive at Aptos Creek Road;
- Installation of a left turn lane on eastbound Soquel Drive at the new north-south street with a one-way stop sign with right-turn only onto Soquel Drive;
- Modification of signal phasing to provide permissive left-turn phasing for Aptos Rancho Road, located outside of Aptos Village;
- Installation of an exclusive right-turn lane with storage length of at least 300 feet plus transition on eastbound Soquel Drive at

the Soquel Drive-State Park-Sunset Way intersection, located outside of Aptos Village. Since the installation of a right-turn lane has right-of-way issues on the southwest corner of the intersection if ideal lane widths are used, narrower lane widths are recommended.

Assuming that future developments are conditioned to provide those traffic improvements, it appears that development in the neighborhood of that intensity could address the associated traffic impacts, and to some degree, improve current conditions.

Based upon the economic background reports, it appears that this scale of development will also provide the critical mass of development needed to support the vitality of the business area and an active pedestrian element in the Village. Based on further analysis of infrastructure costs, it appears that this level of development can also provide the financing needed for the new infrastructure. While this analysis will assume that the maximum quantity of new development that can be allowed in the Village Core Area will be no greater than 75,000 gross square feet of the total new commercial buildings and new residential use should constitute no greater than 63 new residential units, it is important to note that the issue of proper scale for the feeling of the Village must still be addressed. Scale and other design issues are further explored in Chapter 6.

COMMERCIAL USES

On-site parking and landscaping requirements ultimately limit the area available for commercial use square footage. The County's zoning regulations do not have a maximum limit on commercial lot coverage (the amount of the lot area physically covered with buildings). But the most likely parking-intensive uses anticipated in the Village Core are food service and medical office uses. County parking standards for food service require one on-site parking space per 100 square feet of area, excluding storage and truck loading area, contrasted with a requirement of one space per 200 square feet of area for retail and general office uses. As well, medical uses require larger parking requirements per square foot of building area (based on the number of practitioners.) A Planned Unit Development (PUD) will be required as an implementation measure of this Plan for the Village Core and is discussed more fully in Chapter 7. The Planned Unit Development will need to establish an upper limit for food-service to ensure that the ultimate combination of uses does not exceed available parking capacity.

The market study indicated office use was the weakest potential commercial use and suggested that office use comprise a relatively small percentage of the total commercial use. As part of the implementation of this Plan, the required Planned Unit Development (PUD) shall specify a limit for new office uses.

In order to respond to the economic report conclusions, the Village Core must include an anchor store (such as a specialty grocery store) in the Apple Barn building. In order to reinforce the Plan goal of attracting small-scale businesses to the area, only one additional anchor use not exceeding 13,000 square feet in size is allowed, subject to review by the Board of Supervisors. In order for a second anchor use to be considered, the developer shall be required to provide an update to the original market study that indicates a second anchor of up to 13,000 square feet is necessary for commercial viability of the project; and that without a second anchor use the project will not be economically viable. The size and type of other individual commercial uses will be determined by the Planned Unit Development (PUD) for the Village Core. (*Revised by Resolution 239-2012*)

RESIDENTIAL USES

Residential uses developed in conjunction with commercial uses enhance the economic viability of commercial uses. Having people living in the Village helps create a more vibrant and livable community. New housing is clearly indicated as a component of new development in the Village Core.

Recognizing that the amount of new residential development must be limited so as not to overwhelm the Village commercial activities, this Plan limits the number of new residential units in the Village Core to not exceed 63 units (this figure includes transitional residential units at the north of the Village Core). As well, the total unit sizes should not exceed 50% of the square footage of the mixed-use and commercial buildings so that they do not overwhelm the scale of the commercial uses in the Village.

The Village Core is adjacent to an established Urban Low density residential neighborhood to the north. In order to provide an orderly transition from this area to the commercial areas in the Village Core, the existing area designated Urban Medium density residential on the north side of Granite Way will remain residential and, in addition, a portion of the area on the south side of Granite Way (at the corner with Cathedral Drive) may be used for exclusive attached housing residential purposes.

Like all projects containing residential development, residences built in the Village Core will be required to meet the housing affordability requirements of the County. An allowance for clustering required affordable units may be considered as part of a Planned Unit Development application for the Village Core.

KEY HISTORIC STRUCTURES

As noted previously, the Village Core was the site of lumber milling and several apple processing and packing operations. One building from the area's past use of apple processing remains: the Apple Barn at the corner of Trout Gulch Road and Cathedral Drive (given an historic rating of NR-3—a designation that recognizes its nomination by the County for national designation). Also located in the Village Core is the Bayview Hotel (rated NR-1 - a nationally recognized structure) and the old Aptos Firehouse/VFW Hall just west of the Bayview Hotel (rated NR-5 - of local interest).

New buildings proposed adjacent to the Apple Barn building shall be architecturally compatible with the Apple Barn. It is envisioned that the Apple Barn could be used as an anchor store. This Plan envisions that the Apple Barn will be relocated to allow its presence on the Village Common and properly interact with the other new buildings. Any such movement will likely require some reconstruction. Because it is an historic resource of significance, any movement, exterior change, or reconstruction of the Apple Barn will require special review and approval by the County's Historic Resources Commission. Available technical information suggests that a minor change in location will not adversely affect the significance of the Apple Barn, given the condition of the surrounding setting. The Plan assumes that the small warehouse, a non-historic building adjacent to the Apple Barn, will be demolished. Any exterior changes must be sensitive to the historic significance and architectural features of the building and any relocation must follow the Secretary of the Interior standards for relocation such that the NR 3 rating of the Apple Barn is not compromised.

To facilitate the new north-south street and the development of additional buildings, the historic Aptos Firehouse/VFW Hall will need to be demolished. Technical studies have determined that the structure is unsound and could not be relocated or restored without complete reconstruction of the building. The County's Historic Resources Commission has approved the demolition of this structure. (*Revised by Resolution* 239-2012)

When future developers submit Historic Resource Preservation Plan applications to relocate the Apple Barn, the Historic Resources Commission will determine if the relocation can be accomplished in a manner that preserves the building's historic integrity and NR rating and impose appropriate conditions. If the Historic Resources Commission finds that this cannot be accomplished, the Aptos Village Plan will need to be amended to address the land use of the structure in its current location. (*Revised by Resolution* 239-2012) Finally, given the highest rating of historic significance assigned to the Bayview Hotel, any new structures built adjacent to that site must be reviewed by the Historic Resources Commission to ensure that they do not compromise the historic context of this very important historic resource and centerpiece to the character of the Village.

Figure 12 illustrates in one place the key elements proposed by this Chapter for the Village Core. In addition to new roadways and private and public open spaces, it suggests the likely relocation of historic structures and possible footprints for new residential, commercial and mixed-use buildings. Figures 23 & 24 in Chapter 6 provide more detailed requirements for these possible buildings.

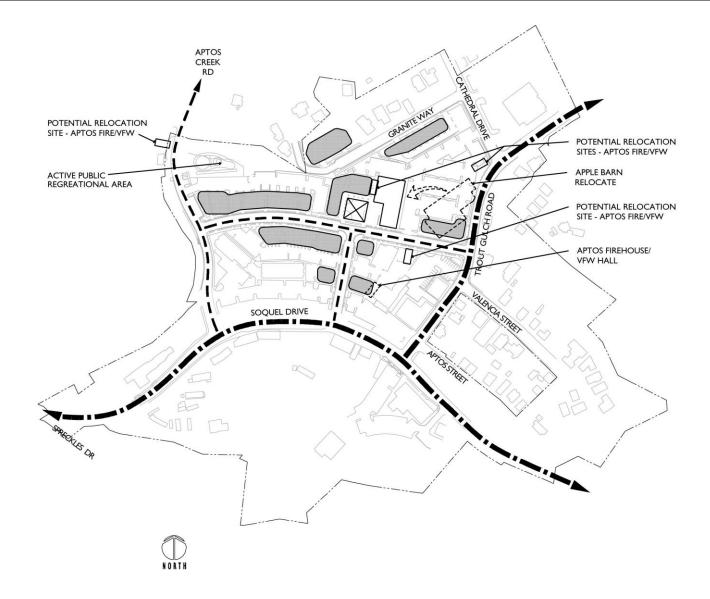


FIGURE 12: VILLAGE CORE DEVELOPMENT POTENTIAL

This page intentionally left blank.

CHAPTER 5: INFRASTRUCTURE

The infrastructure in the Village is already inadequate in many ways to address the needs of existing development. Currently residents and business owners and customers are dealing with the impacts of outdated infrastructure - whether in the form of traffic congestion, inadequate drainage systems or parking shortages. Therefore, it is critical that any new Plan for the Village carefully review needed infrastructure—not only to address current needs, but also to address additional demand created by new development.

The projects envisioned by this Plan will require a wide range of infrastructure improvements to the Village area, including traffic improvements, expanded customer, resident and employee parking, improved drainage, sewage and water distribution systems, and park and open space amenities. This section of the Plan addresses those improvements and how to finance them. Without a clear plan for needed improvements and a means to finance them, as has happened in past planning efforts, this Plan will not be realized.

ROADWAY & TRAFFIC IMPROVEMENTS

As stated previously, this Plan requires the construction of new roadways to serve the Village, including a new east-west roadway north of Soquel Drive, a north-south roadway connecting Soquel Drive to the new east-west roadway, and changes to Granite Way and Aptos Creek Road. To address current traffic congestion and the additional traffic anticipated from new development in the Village, several traffic studies have been completed over the years to identify the proper level of traffic improvements that need to be included in the Plan to address traffic impacts. Those additional improvements include the following:

- The installation of traffic signals at the Soquel Drive-Trout Gulch intersection, including a left-turn lane on westbound Soquel Drive at Post Office Drive;
- Installation of traffic signals at the Soquel Drive-Aptos Creek Road intersection, including a left-turn lane on eastbound Soquel Drive at Aptos Creek Road;
- New traffic signals shall have the appearance of older style signals to be compatible with the historic nature of Aptos Village;
- Installation of a left turn lane on eastbound Soquel Drive at the new north-south street with a one-way stop sign with right-turn only onto Soquel Drive;
- Includes left turn and right turn lanes on the new east-west at the intersection with Trout Gulch Road;
- Modification of signal phasing to provide permissive left-turn phasing for Aptos Rancho Road, located outside of Aptos Village (required by the traffic study).
- Installation of an exclusive right-turn lane with storage length of at least 300 feet plus transition on eastbound Soquel Drive at the Soquel Drive-State Park-Sunset Way intersection, located

outside of Aptos Village (required by the traffic study). Since the installation of a right-turn lane has right-of-way issues on the southwest corner of the intersection if ideal land widths are used, narrower lane widths are recommended (required as an environmental review mitigation measure).

Additionally, the County and future developers will need to work with the owner of the rail line through the Village as well as the California Public Utilities Commission to address safety concerns related to the current and proposed railroad at-grade crossings and safety barriers. These crossings and safety barriers are subject to the approval and conditions of the California Public Utilities Commission and if these cannot be met, the Plan will need revision.

While Soquel Drive is a major arterial in the Aptos area, it is only a 50-foot wide right-of-way. The narrowness of the right-of-way

presents a challenge for providing the required and desired feature upgrades to this major road. As illustrated in Figure 13, it is envisioned that Soquel Drive will be improved with 10-11' travel lanes, left turn pockets at Soquel-Aptos Creek Road, Soquel-Trout Gulch Road and at the intersection of Soquel Drive and the new north-south street. Sidewalks will be provided on the southerly side of Soquel Drive and bike lanes on both sides. Parallel parking will be retained, to the extent feasible, on the north side of Soquel Drive. If feasible, the County will include a mini/micro park along the south side of Soquel Drive, in the vacant area between buildings. This could provide a resting spot, with a beautiful ocean view.

Overall roadway and traffic improvements are illustrated in Figure 14.

4' Sidewalk	12' (Parallel Parking and Bike Lane)	10'-11' SB Travel Lane	10'-11' Left Turn Pocket	10'-11' NB Travel Lane	5' Bike Lane	Undefined Shoulder	
South Typical Cross Section North FIGURE 13: SOQUEL DRIVE IMPROVEMENTS							

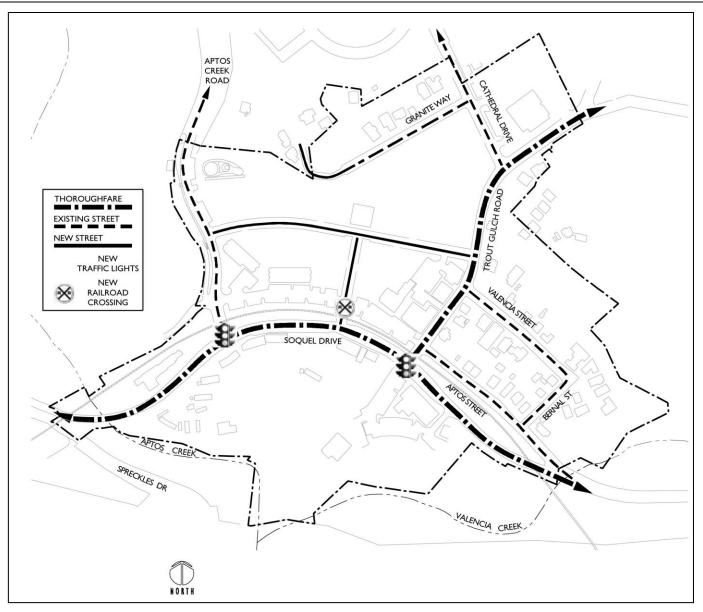


FIGURE 14: TRAFFIC IMPROVEMENTS & NEW ROADWAYS, INCLUDING INTERSECTIONS, SIGNALS, & RR XING IMPROVEMENTS

PEDESTRIAN IMPROVEMENTS

Safe movement of pedestrians from one end of the Village to the other is a critical ingredient to the success of the Village Plan. Without improvements, the older part of the Village and the area of new development will never function as one integral Village area. Soquel Drive serves as the single biggest impediment to pedestrian access throughout the Village. Crossing this busy street can be hazardous. Pedestrian access into and out of the Village is also constrained by the lack of sidewalks at the railroad overpasses on Soquel Drive at each end of the Village. Finally, all the streets within the Village have gaps in the sidewalk system. Figure 15 illustrates the location of existing sidewalks in the Village.

Making the Village pedestrian friendly is an important Village Plan goal. New development will be required to create a network of sidewalks that provide for pedestrian connectivity. The elements of a pedestrian-friendly neighborhood include:

- Sidewalks along the edge of all streets, where feasible, and along all building frontages.
- Sidewalk widths that are comfortable for walking two or three people abreast.
- Sidewalks within parking areas and connecting parking areas to street frontages.
- Mid-block sidewalks that connect to parking located at midblock.
- Barrier-free crosswalks with traffic controls, where possible.
- Crosswalks of a contrasting color and/or texture to heighten their visibility and aid in calming traffic.

- Pedestrian amenities such as benches, lights, trash receptors and landscaping.
- Shading for principal sidewalks with street trees, awnings, canopies and arcades.
- Encourage other off-road or other pedestrian access throughout the Village.

It is critical that most of these improvements be installed concurrently with the private commercial and residential improvements, particularly the crossings of Soquel Drive. Needed sidewalk improvements are illustrated in Figure 16

In addition, a new pathway or stairway from Aptos Creek Road to the Aptos Village Park is highly desirable to provide improved access to the Park from Aptos Village.

BUS & BIKEWAY IMPROVEMENTS

Bus service is currently provided to the area from Routes 54 and 71 that run between Santa Cruz and Watsonville along Soquel Drive and Freedom Boulevard.

Bicycle lanes exist along parts of Soquel Drive and Trout Gulch Road, but do not connect Aptos Village with other parts of Aptos to the east and west due to the narrowing of Soquel Drive at the two railroad overpasses at each end of the Village on Soquel Drive.

Needed bike improvements include better signage throughout the Village, such as more sharrows and clearer signs about bikes riding in the traffic lane where there are no bicycle lanes. In addition, bike racks should be provided throughout the Village, and secure bike storage should be included in conjunction with rental housing. Figure 17 shows existing bicycle lanes.

Bus stops will be improved with turnouts, shelters and connecting sidewalks and other pedestrian improvements. Bus stop alternative locations are illustrated in Figure 18



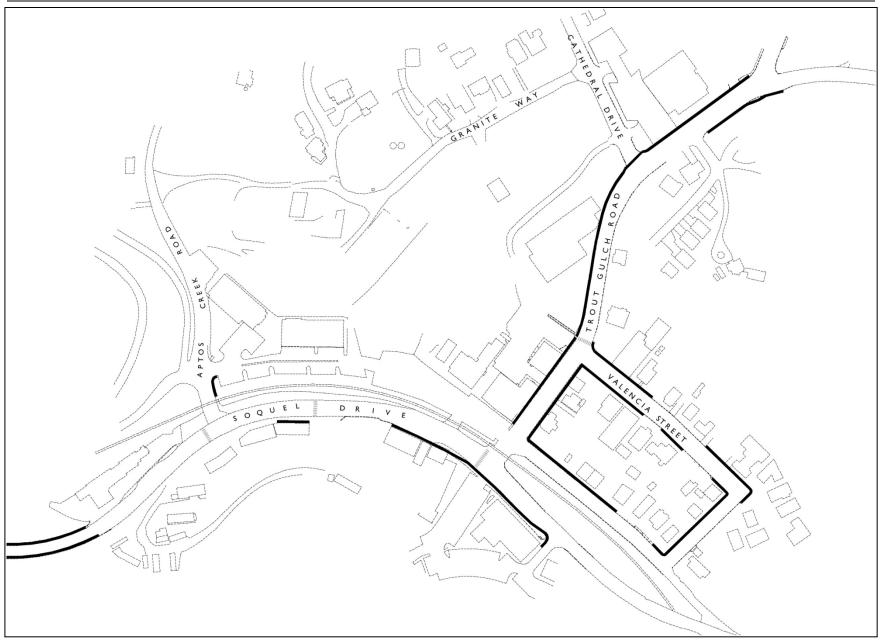


FIGURE 15: EXISTING SIDEWALKS

Aptos Village Plan

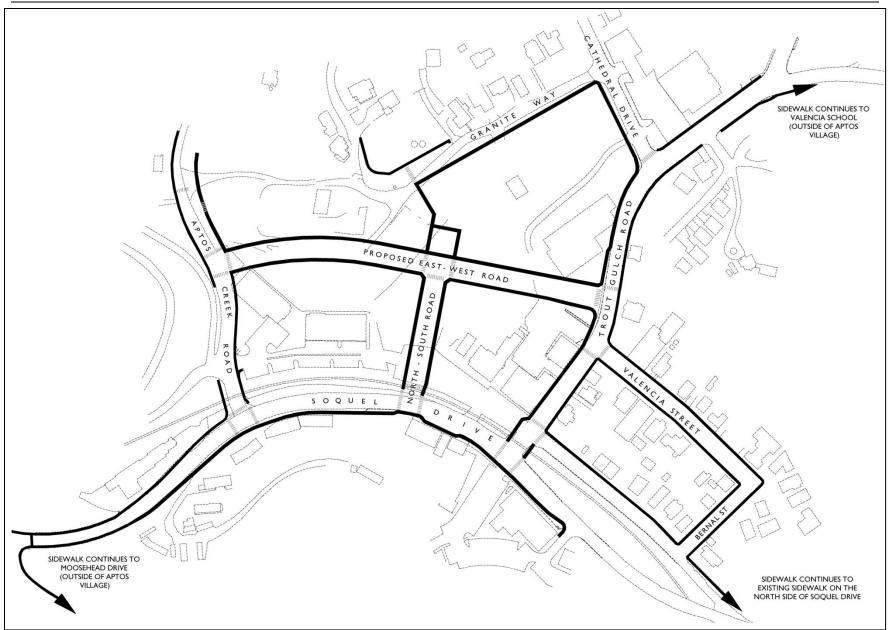


FIGURE 16: PROPOSED SIDEWALKS

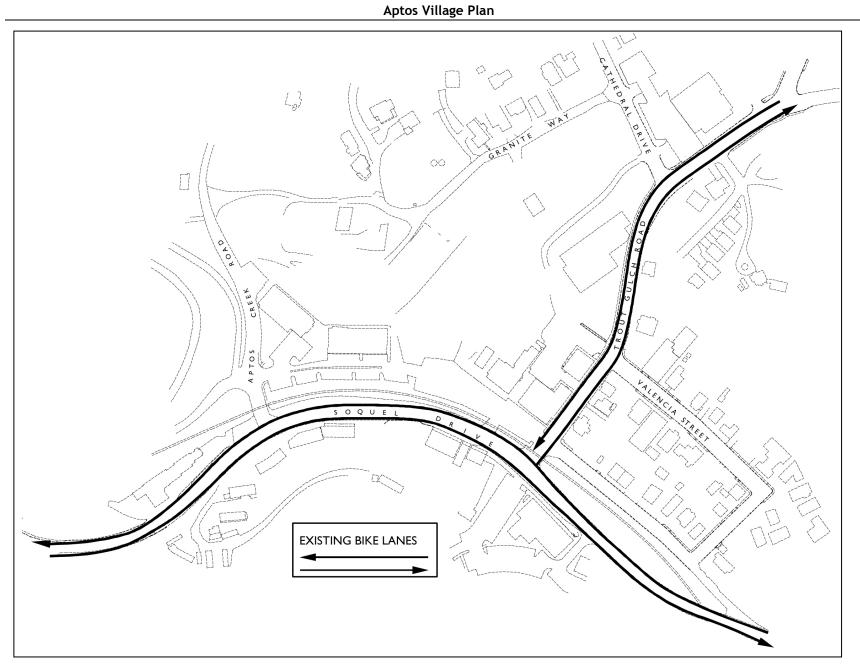


FIGURE 17: EXISTING BIKE LANES

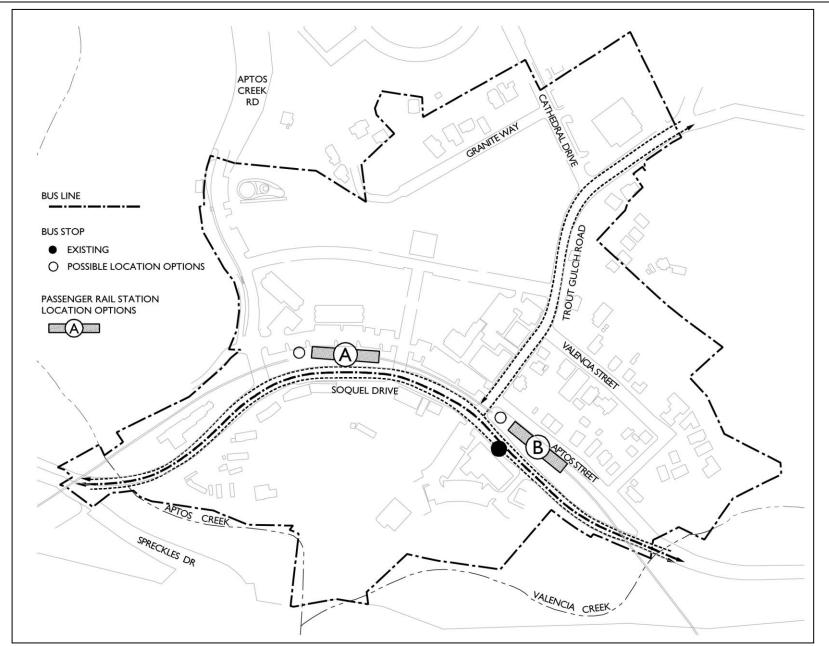


FIGURE 18: BUS AND RAILROAD OPTIONS

RAILWAY LINKS

For many years there has been community-wide discussion about the potential for public ownership of the rail system and the potential for someday having a passenger rail system serving the area. While it is premature to assume that there will be passenger rail service, it is prudent to accommodate the potential for such a plan to occur in the future. Therefore, the Plan identifies two alternate areas to be set aside for locating passenger-loading areas should passenger rail service or a tourist trolley be provided in the future. Both locations A and B are 40' wide and 200' long and bisected by the railroad tracks. Both locations are well connected to the Village by sidewalks. These are illustrated in Figure 18.

VEHICLE PARKING

Existing parking in the entire Village includes about 140 spaces on the street and 375 spaces in parking lots for a total of about 515 spaces. The existing Village Core includes 145 parking spaces in parking lots. It should be noted that this does not include the informal parking that currently is used in the core area - along the north side of Soquel Drive and at the entrance to Nisene Marks Park. As well, these parking tabulations do not include the offstreet parking spaces that serve existing single-family residences on Granite Way, Valencia, Bernal and Aptos Street.

The existing parking supply is poorly distributed and badly connected by driveways and sidewalks to the businesses served. Future parking must not only provide all parking required for new uses, but also ensure that any existing parking lost to street improvements be replaced when sizing the new parking areas.

New off-street parking spaces must be well located to conveniently serve adjacent commercial and residential uses and be well connected by driveways and sidewalks. Additionally, some 80 to 85 more parking spaces will be provided on the new streets.

The Planned Unit Development (PUD) will address the parking needs of the Village Core and require adequate on and off-site parking be provided in the range of 400-500 new spaces dependant on the ultimate amount of new commercial space, residential units and intensity of commercial uses. All new residential units must have reserved on-site parking that is commensurate with the number of bedrooms in the unit. The 400-500 new required spaces will likely exceed the standard number of required parking spaces and can, therefore, be used to mitigate the existing parking spaces lost to street improvements.

In addition, parking spaces for the future active public recreational use and parking for users of Nisene Mark State Park will be addressed in the PUD. Parking requirements for other areas of Aptos Village are found in Chapter 4.

It is also important to recognize that future County-sponsored improvements along the north side of Soquel Drive could reduce the number of informal parking spaces. This could occur with or without the additional development in the Village Core, given the need to formalize public transit pullouts and related pedestrian access in the area. Retention of this existing on-street parking is a high priority and any spaces lost should be replaced, if feasible. As well, installation of an eastbound left turn pocket at the Soquel Drive/Aptos Creek Road intersection will require reconfiguring parking at the commercial property (APN 41-561-04) at the northwest corner of that intersection (currently Britannia Arms). The design of this intersection should remove as few existing parking spaces as practical.

WATER DISTRIBUTION

Currently, water distribution lines in Aptos Creek Road, Soquel Drive, Trout Gulch Road, Cathedral Drive and Granite Way provide water to serve the Village's needs. The system is owned and operated by the Soquel Creek Water District (SCWD). However, with the exception of the extension along Granite Way, the interior portion of development area lacks any existing facilities. Water mains are generally 6-inch to 8-inch diameter. Existing SCWD wells are located in the "flatland" area south of Soquel Drive and along the westerly side of Aptos Creek Road. Through discussions with personnel at both the SCWD and Aptos/La Selva Fire Protection District, it has been determined that the existing water system is adequate to meet fire flow demands as well as the proposed Village Plan needs.

In conjunction with new development, new water lines will be installed throughout the development area. Additionally, SCWD has identified a potential need for a well site within the Village Plan area.

WATER SUPPLY

The issue of the source of water supply is a different issue than how it will be distributed. Over the years, the groundwater basin that serves as the principal source of supply for the Soquel Creek Water District, has reached or exceeded its safe yield. As a result, the District has implemented a number of measures to ensure the protection of the water supply for current and future customers. In particular, they have instituted a "water offset" program that requires developers to retrofit existing water consuming fixtures on other properties in an effort to create "new" water to meet the needs of the new development. In fact, the program requires the offset to exceed the projected water demand for the new development (currently 1.2 to 1.) Any development in the Village will be subject to these or subsequent requirements adopted by the Soquel Creek Water District in addition to using drought-tolerant landscaping.

SEWER SERVICES

Much like the existing water system, sanitary sewer mains exist around the perimeter of the development area with short extensions along Granite Way and from Trout Gulch Road to serve the Bay View Hotel and surrounding buildings. The system is part of the Santa Cruz County Sanitation District system.

An 8-inch line runs north along Aptos Creek Road approximately 600 feet and will provide connection points for extensions into the westerly portion of the development area. The 8-inch line ties into the system in Soquel Drive flowing westerly toward Spreckles Drive. Waste from the easterly half of the site as well as surrounding neighborhoods is collected in Trout Gulch Road. From there an 8inch line carries it east along Valencia Street, then Bernal Street to Soquel Drive from where it leaves the Village heading easterly.

All waste from the Village area is sent to a pump station near the beach in Rio del Mar flats, where it will be piped in existing mains northward to the main sewage treatment plant in Santa Cruz. The Santa Cruz County Sanitation District has conducted video inspection of the existing systems within the entire Village Plan area and has identified the need to replace some of the mains. These improvements will be made by the Sanitation District prior to or in conjunction with any other infrastructure improvements made in conformance with the adopted Village Plan.

STORM DRAINAGE

Presently, the Village area has very little in the way of storm drain improvements other than a system in Trout Gulch Road at the intersection of Cathedral Drive. That system conveys storm water easterly to Valencia Creek. Elsewhere throughout the Village storm runoff is handled by surface means in an informal and unregulated fashion with about 2/3 draining to Valencia Creek and about 1/3 draining to Aptos Creek. See Figure 20 for the existing storm drainage system. Soils behind the existing buildings along the northerly side of Soquel Drive are frequently saturated during the winter season, resulting in several areas of standing water. In the lower regions around Aptos Station and the Bay View Hotel, runoff from the parking areas is generally directed toward the northerly side of the railroad tracks paralleling Soquel Drive where the water tends to pond in the winter months before flowing into Aptos Creek.

Future development must provide engineered drainage improvements that will maintain or improve pre-development release rates and include an engineered system of inlets and storm drains designed to convey peak runoff to designated points of discharge near Aptos Creek and Valencia Creek (as conceptually illustrated in Figure 21). Detention basins, bioswales, rain gardens and other similar "Best Management Practices" will be required to maintain or improve pre-development release rates, maintain water quality and supply and protect the two creeks from hydrologic disturbances. Future developers of the Village Core area will be required to coordinate drainage infrastructure and management.

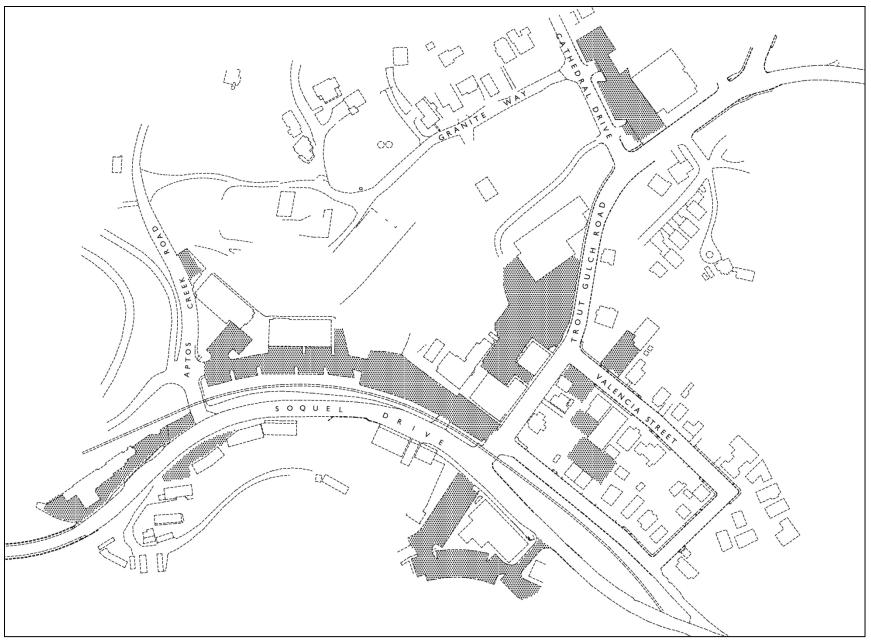
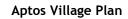


FIGURE 19: EXISTING PARKING



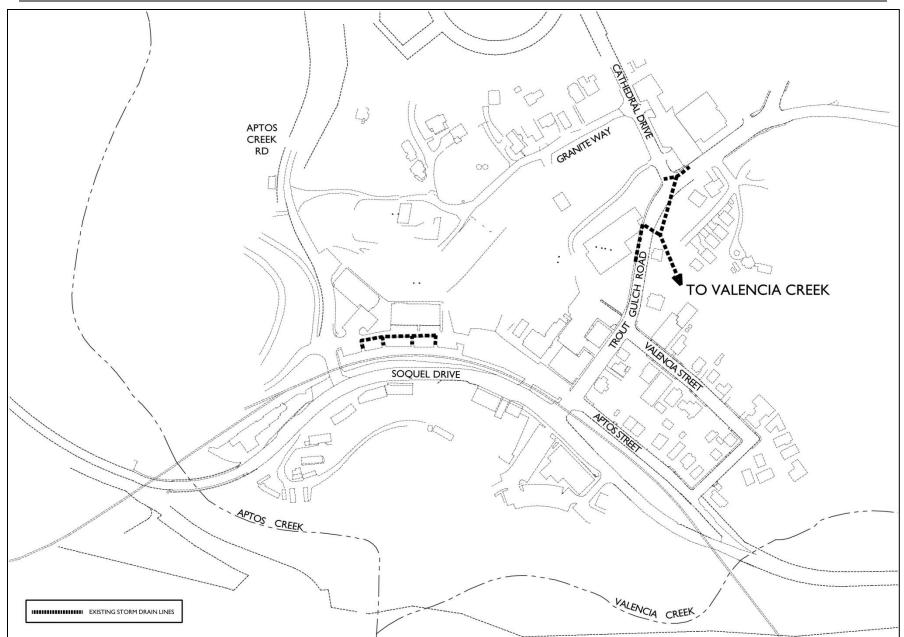


FIGURE 20: EXISTING STORM DRAINS

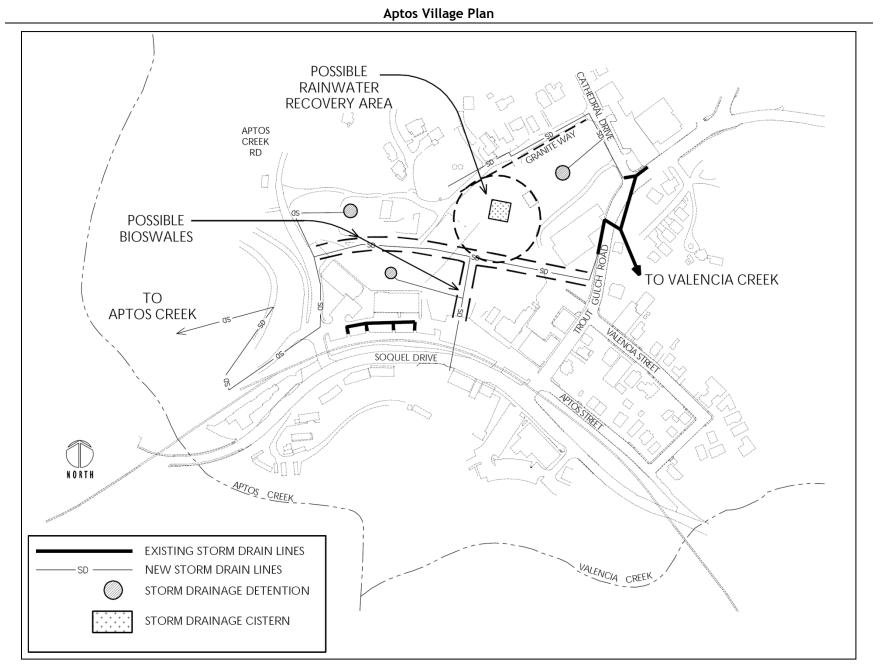


FIGURE 21: PROPOSED STORM DRAINS

INFRASTRUCTURE FINANCING

Providing financing for the scale of infrastructure needed to make this plan possible is a major challenge. Preliminary estimates suggest costs for infrastructure improvements at approximately \$10 million (in 2007 dollars). The majority of these costs will need to be borne by future developers, under the guidance of this Village Plan. It will be critical to ensure that the Plan provide adequate development potential on vacant properties to allow developers to shoulder these substantial costs. It is also appropriate for the County to play a role in financing and constructing some of these improvements.

This Plan envisions that the Village Core be developed as a whole, although various aspects of the development may be phased. As part of the Planned Unit Development (PUD) for the Village Core, the developers may request that the Board of Supervisors direct the use of impact fees to particular County projects in the Village or reduce all or a portion of the applicant's impact fees in recognition of other off-site improvements that they will construct in and near the Village.

Design and construction of a new east-west street, and new northsouth street connecting Soquel Drive to the new east-west street by the developer will qualify for fee offsets.

The following off-site improvements qualify for fee offsets, based on total costs:

- Design and construction of drainage systems outside the boundaries of the Village Core.
- Although not offsite, the active public recreational use area donation (dedication) to the County.
- Modification of signal phasing to provide permissive left-turn phasing for Aptos Rancho Road, located outside of Aptos Village.

This Plan envisions that the following improvements will ultimately be constructed by the County, as part of the overall improvements to the Village area:

- Traffic signals and westbound left turn lane onto Post Office Drive for Trout Gulch/Soquel Drive intersection;
- Traffic signals and eastbound left turn lane for Aptos Creek Road/Soquel Drive intersection;
- Cost-share improvements to Aptos Creek Road roadway with future developers;
- Railroad safety barriers where they are required for Aptos Creek Road and Trout Gulch Road railroad crossings.
- Sewer mainline replacements and upgrades along Soquel Drive, Trout Gulch Road, Aptos Street, Bernal Street, Valencia Street and across the northern portions of APNs 41-011-32 and 041-011-34.
- Roadside improvements along the north side of Soquel Drive (between Aptos Creek Road and Trout Gulch), Aptos Creek Road, and Trout Gulch (except the frontage of the new development areas).
- Installation of an exclusive right-turn lane with storage length of at least 300 feet plus transition on eastbound Soquel Drive at the Soquel Drive-State Park-Sunset Way intersection, located outside of Aptos Village. Since the installation of a right-turn lane has right-of-way issues on the southwest corner of the intersection if ideal land widths are used, narrower lane widths

are recommended (an environmental review required mitigation measure for cumulative impacts).

- Installation of an accessible pedestrian pathway from Aptos Creek Road to the Aptos Village Park.
- Pedestrian improvements across the Soquel Drive Bridge, from Soquel Drive along Spreckles Drive to Moosehead Drive and along Trout Gulch to the Valencia Elementary School. These improvements may occur at a later date, depending on available funding.

Based on the most recent cost estimates, the developer would be responsible for approximately 52% of the overall infrastructure costs, or about \$4,200,000. The County's share (in 2007 dollars) would be about \$3,750,000 which would need to be financed through development impact fee revenues, grants, or other sources. A pay back protocol for developer-financed infrastructure utilized by later developers is appropriate and shall be included in the Planned Unit Development. The County's CIP should be updated to include the County's share of improvements. It is possible that some components of the infrastructure improvements that are the responsibility of the County could lag behind the development, if adequate public funding sources or grants cannot be identified; however, needed improvements to the Soquel Drive-Aptos Creek Road and Soguel Drive-Trout Gulch Road intersections must be installed prior to occupancy of new buildings in the Village Core whose traffic will impact these intersections. The Planned Unit Development will address the phasing of and responsibility for infrastructure improvements in more detail.

CHAPTER 6: DESIGN

The purpose of this Chapter is to define in more detail the design requirements for the Village area and for the new development area in the Village Core.

Residents of Aptos have experienced numerous proposals for new developments in the area over the years. For a number of reasons, property owner cooperation and financial feasibility has faded over time. The point of this Chapter is to clearly define the foundation design concepts that will be expected of anyone attempting to implement this Plan -- whether next year or ten years from now.

UNIFYING THE VILLAGE

Before engaging on the details for new possible developments in the Village Core, it is important to first establish key design elements that will serve to unify the overall Village area. Because it is important for the entire commercial area in the Village to function as one cohesive area, with the benefits of the new development experienced by the entire business district, it is important to unify the area with regard to a number of key features, including:

- Entry signage for the Village,
- Common private business signage standards,
- Common street lighting,
- Integrated pedestrian improvements, including key connections across Soquel Drive,

- Access from public transit to all areas of the business district,
- Common street side landscape features, where possible, and
- Common architectural design standards among the commercial buildings.

These are discussed in more detail in the following sections of the Plan.

SIGNAGE

ENTRY SIGNAGE

Clearly defined complementary entry signs for the Village should be provided along Soquel Drive at the eastern and western entries to the Village, as well as entering the Village from Trout Gulch Road. The location of this signage will be addressed in conjunction with planned improvements to Soquel Drive and Trout Gulch Road.

PRIVATE BUSINESS SIGNAGE

The regulations for business signage in this section are specific, as signage in the Hihn Subdivision and South of Soquel Drive areas will not be further regulated by a PUD.

Private business signage throughout the older and newer sections of the Village should reinforce the pedestrian character of the area. While harmony of signage is desirable, uniformity stifles the uniqueness of the Village; therefore, several types of acceptable signage are allowed.

The following are the sign standards for the Village Plan area:

- The maximum sign area is limited to ½ square foot (72 square inches) per lineal foot of the frontage of the business. Sign area includes:
 - The area within a well-defined sign border;
 - On a sign without a defined border, the area within the perimeter which encloses the letters, symbols or logo.
- More than one sign per business is allowed as long as the maximum sign area is not exceeded.

Allowable sign types include (also see Figure 22):

- 1. Wall signs
- 2. Blade signs: Blade signs may extend out from the façade or hang from porch and arcade soffits. There must be at least 7 feet of headroom to the bottom of the sign. The sign is limited to 24" extending from a wall or hanging from a soffit. Soffit signs must have a 6" gap between the sign and the soffit. One blade sign is allowed per business
- 3. A-Frame (Sandwich Board) sign: (one maximum per business) not exceeding 24" in width and 36" in height located inside a dooryard and not impeding pedestrian traffic. The sign shall be removed when the business is not open.
- 4. Window Signs: Window signs are allowed in storefront windows except in any portion of the window between 3 feet and 6 feet above the sidewalk. Window sign area must not exceed 20% of the glass area of the window in which it is located.
- 5. One monument sign may be allowed for each of those buildings facing Soquel Drive or Trout Gulch Road.

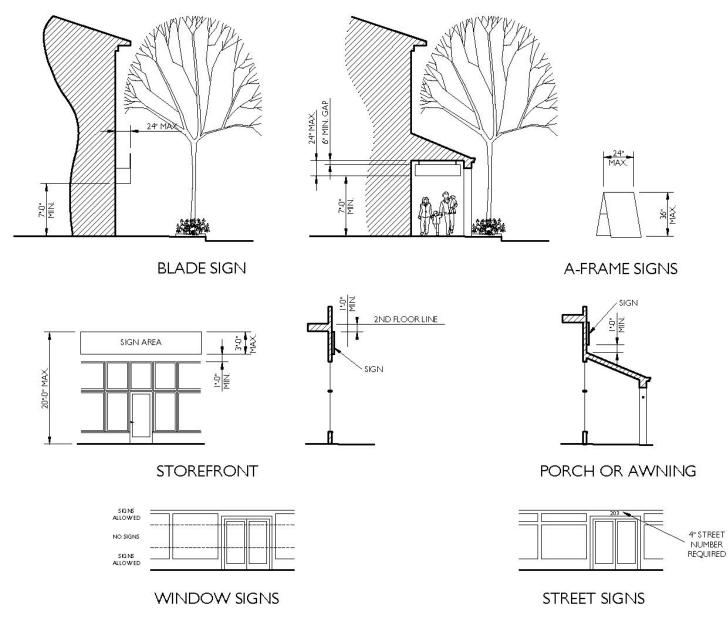
Prohibited sign types include:

- 1. Roof signs
- 2. A-Frame (Sandwich Board) signs located outside of a dooryard or impeding pedestrian traffic.

3. Monument signs for buildings not facing Soquel Drive or Trout Gulch Road.

SIGN LIGHTING

Wall, blade and window signs may be lit from above. Monument signs may be lit from below. Internally lit and box signs are not allowed. Neon signs are not allowed; however, accents are allowed.



STREET LIGHTING

Street lighting in the Village should be consistent and complement the character of the architecture of the Village by being historically appropriate. Lighting should illuminate the street and not upper-story residential units or the night sky.

It will be important to establish a funding mechanism for maintaining the new street lighting, ideally funded by merchants in both the established and new business areas.

STREET FURNITURE

Attractive street furniture can serve as jewelry to a neighborhood's appearance. Benches, waste receptacles, landscaping grates and similar items should be selected for both their utility and enhancement of the architectural character of the Village.

TRAFFIC SIGNALS

New traffic signals shall have the appearance of older style signals to be compatible with the historic nature of Aptos Village.

CROSSWALKS

Crosswalks shall be of a contrasting color and/or texture to heighten their visibility and aid in calming traffic.

FENCING

New fencing shall not obstruct public views of the Monterey Bay.

INTEGRATED PEDESTRIAN IMPROVEMENTS & DISABLED ACCESS

As was already illustrated in Chapter 5, sidewalks will need to create a strong pedestrian connection between the new and older portions of the Village. Additionally, it will be critical that access for persons with disabilities be provided from the new, more formal transit bus pullouts to both the established and new commercial areas of the Village.

UNIFYING LANDSCAPE FEATURES

Since the new east-west and north-south roadways will be designed and built to include street trees and other landscaping, it will be important to provide such features, with similar drought-resistant landscaping materials, as part of County-funded improvements along Soquel Drive, Trout Gulch Road, and Aptos Creek Road. Because the width of the right-of-way is limited in some areas, such features would only be required where adequate space exists. Additionally, it will be important to establish a funding mechanism for maintaining such landscaping, ideally funded by merchants in both the established and new business areas.

ARCHITECTURAL DESIGN

The issue of architectural design is a more delicate topic. Some would suggest that new buildings be designed to strictly conform to the predominant architectural character of the established business area. Others would argue that new structural design requirements, available materials, and the desire for providing opportunities for more diversity in architecture would lead to a lighter touch in terms of architectural standards. In fact, there is room between these two perspectives, which allows for newer buildings that meet current standards while reflecting some of the key elements of the current style buildings. The new Appenrodt building at the southeastern corner of the Soquel Drive/Trout Gulch intersection (APN 41-042-47) is a good example of balancing these two goals.

This Plan recommends that balance be extended to new buildings constructed throughout the Village area. In addition, it is required that new buildings incorporate green building principles in layout, materials and finishes. More details for the Village Core Area (Area III) are discussed in the following section.

NEW DEVELOPMENT AREAS

DEFINING OPPORTUNITY SITES

As was the case with the 1979 Design Framework for the Village, this Plan builds from a core framework of elements within which the various development sites become defined. These key elements include the existing and new roadways serving the area and the private and public recreational areas (Village Common and Skatepark).

Once those elements are defined, a series of possible development sites become defined. These are illustrated and numbered in Figure 23, with development potential within each site described below in Figure 24. Altogether, these sites, if developed to the maximum allowed by Figure 24, would add 75,000 gross square feet of new commercial space and 63 residential units to the Village Core area. While there may be some minor variations to what is laid out in that figure, for the purpose of this Plan, it defines the upper limit of possible development.

At the time of initial construction, the total number of residential units, and the residential square footage, may be modified up to 10% to allow minor flexibility in the construction of the project. *(Added by Resolution 239-2012)*

- A. Increases in the residential square footage and the total number of units can only occur within the building sites defined by the Aptos Village Plan. No increase in building height or overall square footage is allowed.
- B. Residential units are not allowed within the first floor or second floor of Building 4, or on the first floor of any mixed-use commercial building.
- C. The maximum increase in residential units is not allowed to exceed 6 additional residential units.
- D. Any increase in residential square footage shall replace approved commercial square footage in the mixed use portion of the development. No additional commercial square footage is authorized.

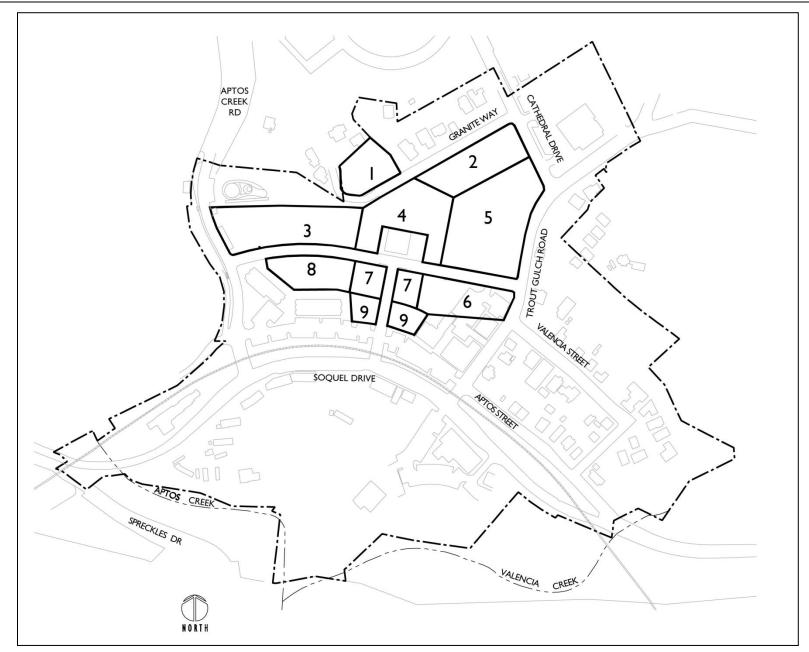


FIGURE 23: MAP OF VILLAGE WITH KEY FEATURES AND DEVELOPMENT OPPORTUNITY

FIGURE 24: DESCRIPTION OF DEVELOPMENT POTENTIAL OF SITES (KEY TO FIGURE 23)

Site #	Maximum Commercial Square Feet	Maximum Number of Residential Units	Maximum Number of Stories	Uses/Other Requirements
1	0	6	3	Multi-Family dwellings developed at RM-3 density. 3 stories allowed if 1 st story is used for in-grade parking.
2	0	11	2	Attached row-house style multi-family dwellings developed at RM-2 density. Some units must front on Cathedral Drive.
3	10,500	17	2 with lofts	Buildings must appear as 2 stories along the new east-west street frontage. A second commercial anchor, not to exceed 13,000 square feet (10,500 sq. ft. + 2,500 sq. ft. from Site #6) may be constructed in this area to create a draw of pedestrian activity along the new east-west street.
4	31,500	8	3	This area includes the Apple Barn and at least two other buildings. 3-story buildings facing the Village Common must minimize shading of the Village Common, include articulation to soften the bulk of 3-story buildings and allow for a harmonious transition to buildings of fewer stories such as the Apple Barn building.
5	13,000	0	2	If a sub-anchor building is proposed for this area, the design of the building, must give the appearance of a multiple tenant building. A portion of the building must front on Trout Gulch Road. Entry and access must be from the new east-west street. (Revised by Resolution 239-2012)
6	Additional 2,500	0	2	Parking may occur off-site through indenture. If no building is proposed for this area, the 2500 maximum square footage may be reallocated to other site(s). The rear of the Bayview Hotel property must be improved to provide a welcoming presence along the new east-west street frontage.

Site #	Maximum Commercial Square Feet	Maximum Number of Residential Units	Maximum Number of Stories	Uses/Other Requirements
7	5,500	7	2 with lofts	Buildings must front on both streets and include an articulated corner feature. Buildings must appear as 2 stories along the east-west and north-south street frontages.
8	6,000	10	2 with lofts	Buildings must appear as 2 stories along the new east-west street frontage.
9	6,000	4	2	Buildings must present well to Soquel Drive and provide a "front" appearance on the new north-south street frontage
Totals	75,000	63		

INITIAL DESIGN STANDARDS

In addition to establishing size, height and uses for the various private development opportunity sites created through this Plan, it is important to establish some basic parameters for the design of the buildings located on these sites. While more detailed design standards will be established in the implementing Planned Unit Development (PUD) for this Plan, key principles can be established at this time, including:

- To encourage more opportunities for quasi-public outdoor uses, establish that the County-controlled right-of-way along the new roadways in the Village Core will only cover the curb-to-curb area, allowing for more flexible uses along the sidewalk areas and private financing for the maintenance of planters and sidewalk areas.
- To create a more pedestrian and business friendly environment, require that new buildings be built in a location close to the new street (through reduction or elimination of

front yard setbacks) with off-street parking generally to the rear of buildings.

- To ensure that larger commercial uses not dominate the new development area or existing commercial areas including the Bayview Hotel, the PUD will establish frontage and appearance standards for anchor, sub-anchor and other new buildings that reflect the historical nature of the Village.
- The architectural style of the buildings fronting the new eastwest and new north-south streets shall give the impression of being constructed over a period of time, as is the case of organic main streets, rather than appearing to be matching or identical.
- To provide for an interesting variety of exterior materials and to honor the character of the current Village, most buildings will be wood-sided, but a variety and mixture of exterior materials are encouraged.
- To encourage more vital activities in commercial and mixed use areas, require dooryard areas that allow for quasi-public

outdoor areas in the front of businesses for street furniture and other uses (see Figure 25), wherever possible.

- To enhance the appearance of the new development areas, require privately maintained planting pockets along the new roadways (see Figure 26).
- To encourage more interest in business areas and passage to parking lots, allow arcades through commercial and mixed use buildings (see Figure 27).
- To encourage residential activity along the new roadways to enhance vitality and create a public presence 24/7, allow overhanging decks (on upper stories) or porches to intrude into traditional setback areas (see Figure 28).
- To encourage more interesting architectural texture, allow other building projections into setback areas (see Figure 29).
- To provide visual interest, a variety of roof types shall be used in both commercial and residential structures; however, flat or mansard roofs are prohibited on commercial or mixed use buildings.
- To provide for complementary storefronts among buildings and provide light and adequate window area, establish standards for storefronts. Awnings may be used to shield glare and provide visual interest (see Figure 29).
- Signs (see text on pages 53 to 54 and illustrations in Figure 22).

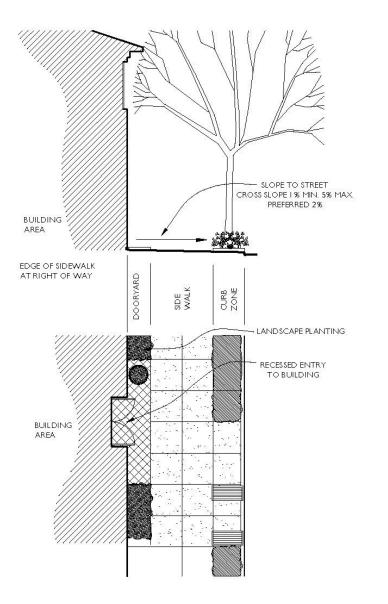


FIGURE 25: DOORYARDS

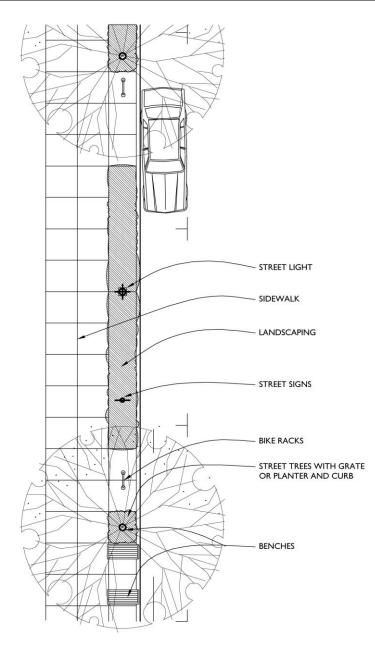


FIGURE 26: PLANTING POCKETS ALONG ROADWAYS

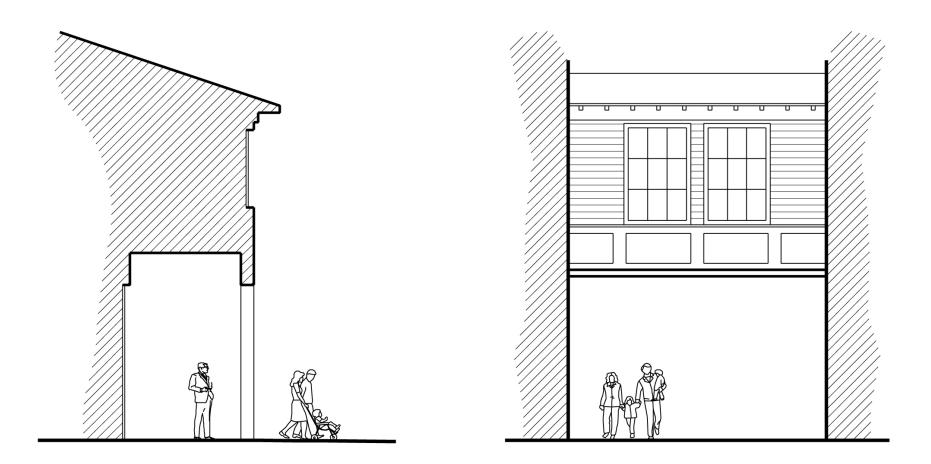


FIGURE 27: ARCADES

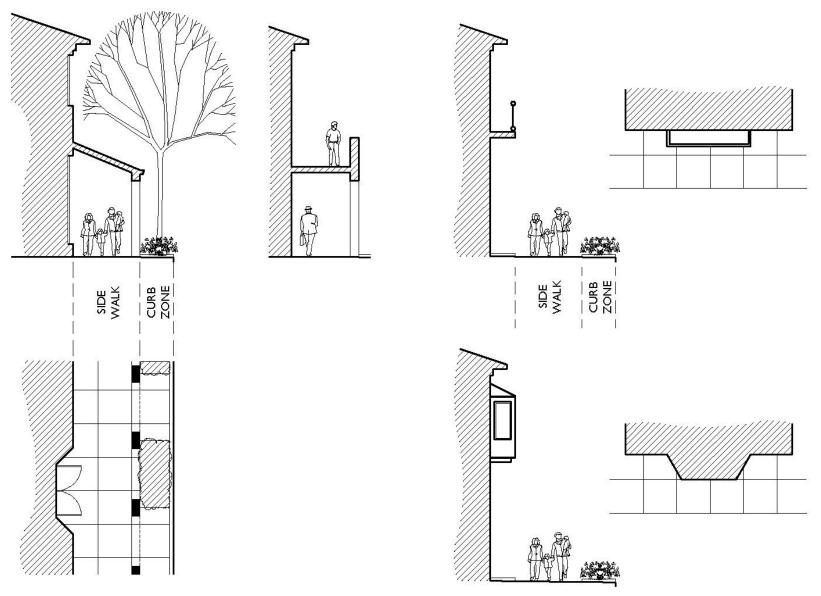
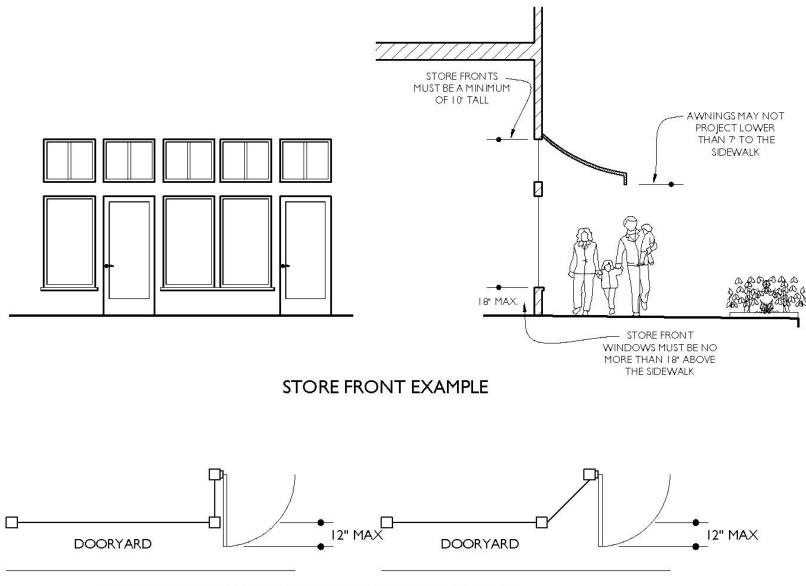


FIGURE 28: UPPER STORY PROJECTIONS



DOORS MAY SWING OVER A DOORYARD BY NO MORE THAN 12"

FIGURE 29: STORE FRONTS

CHAPTER 7: CONCLUSION & PLAN IMPLEMENTATION

For decades there has been an interest in expanding and unifying the various portions of the Aptos Village area. Building on the Aptos Village Design Framework, developed in the 1970s and modified in the 1980s, the community in 2001 came together to update that Framework and provide further details for changes in the Village area, in the form of a Village Plan. The initial stages of the associated community planning process developed a number of key goals for the Plan, including:

- Creating a Village Common at the heart of the community.
- Establishing a new east-west street to connect Trout Gulch and Aptos Creek Roads.
- Establishing a new north-south street connecting Soquel Drive to the new east-west street, intersecting at a Village Common, to provide a face of the new Village Core area to the vehicles and pedestrians using Soquel Drive and to connect the existing Village businesses to the new area.
- Defining improvement of Aptos Creek Road such that it will become a prominent entrance to Nisene Marks State Park.
- An active public recreational use area such as a skate or bike park.
- Building new housing developed as a transitional edge to the existing residential neighborhoods, with commercial and mixed commercial and residential uses in the interior of the Village.
- Defining a network of sidewalks making it pleasant to be a pedestrian in the Village.
- Requiring abundant parking, both on and off street, to make shopping convenient. To enhance the Village atmosphere, most off-street parking will be located behind buildings.

- Establishing well-landscaped streets to give the Village a pleasant and inviting ambience.
- Ensuring a mix of housing, shopping, dining, community services and employment to make the Village a colorful, friendly place and one that complements the scale of the current Village area.
- Providing a mechanism to protect the Hihn Subdivision (east of Trout Gulch Road) as a mixed-use area.
- Providing a mechanism to protect the existing business area along Soquel Drive as a vibrant and integral part of the overall commercial area in the Village.

NEXT STEPS IN IMPLEMENTATION

The preceding pages of this Plan lay out an approach for accomplishing these goals. But it is important, given the complexities of property lines, infrastructure, and market conditions, to provide a clear path for implementing the Plan and the vision. While past efforts for expanding and revitalizing the Village have failed, key past impediments to progress can be reduced through a series of actions, including:

- The County processing amendments to the General Plan and zoning designations for areas of the Village to reinforce this Plan;
- Future developers submitting an application for a parcel reconfiguration of the Village Core properties, in cooperation with the property owners, to conform to the new roadway layout and provide appropriate frontage on the proposed new streets;

- Future developers submitting an application for a Planned Unit Development (PUD) within the Village Core. The PUD will both define what would be expected of the developers and provide certainty for the developers, in light of the substantial private infrastructure required to implement the Plan. That PUD would be subject to public input prior to final approval by the Board of Supervisors.
- Future developers bringing forward specific development proposals to address the requirements of the PUD. These plans would also be subject to public review to ensure compliance with the Plan vision.
- Ultimately, the developer would receive permits to install required infrastructure and build commercial and residential structures in the Village, as allowed by a phasing plan.
- The County installing infrastructure—such as traffic signals and road improvements—as outlined as Chapter 5.

In order to recognize that the Village Plan addresses more than the area of new development, implementation measures should also include:

- Ensuring that key connections are made between the Village Core and the business area along Soquel Drive through pedestrian connections, common lighting and landscaping, and other features.
- Enhancing the vitality of the current business area along Soquel Drive through amending the current zoning for commercial properties to recognize those legal uses that have and will continue to provide services to the larger Aptos community.
- Amending the current zoning for the Hihn Subdivision area to allow continuation of the current mix of uses in the area.

The key steps are described in more detail below.

RECOMMENDED LAND USE AMENDMENTS

One of the first steps to allow the Plan to proceed is putting into place the appropriate General Plan and Zoning designations for the various properties in the Village area. In order to enact the land use designation changes needed to implement this Plan, the following changes are recommended.

HIHN SUBDIVISION

Because the Hihn Subdivision is almost completely built-out, there is no particular reason or advantage to the community to change the existing General Plan land use designations there. As such, it would remain as Community Commercial (C-C), Residential Urban High Density (R-UH), Residential Urban Medium Density (R-UM), Public Facility/Institutional (P), and Urban Open Space (O-U). The Hihn Subdivision area is comprised of commercial, residential and mixed uses. To better recognize existing uses and to allow for flexibility of use and regulation to ensure consistency with the General Plan, under this Village Plan the zoning of the area should be changed to Special Use (SU) while retaining the existing Historic Resource (-L) Combining District for historic structures. This would formally recognize the mix of stand-alone residential, commercial, and office uses as well as mixed uses and allow the property owners to more easily develop and upgrade their properties.

SOUTH OF SOQUEL DRIVE

Land uses in this area should remain commercial, and therefore are recommended to remain Community Commercial (CC), Parks and

Recreation (O-R) and Urban Open Space (O-U) for the parcels included in this Plan. To be consistent with the uses of the rest of the developed parcels in this Plan Area, the zoning of the Plan Area should be changed from Neighborhood Commercial (C-1) and Professional and Administrative Office (PA) to Community Commercial (C-2) and Parks, Recreation and Open Space (PR) and retain the existing Combining Districts.

VILLAGE CORE

Under this Village Plan, the Village Core (including the Residential Transitional area), is proposed to have five land use designations: Community Commercial (C-C); Residential Urban High Density (R-UH); Residential Urban Medium Density (R-UM); Public Facility/Institutional (P); and Park, Recreation and Open Space (O-R). Similarly, the area should be rezoned to seven zone districts: Community Commercial (C-2); Single-Family Residential, 6,000 square feet of land per unit (R-1-6); Residential Multifamily, 2,000 square feet of land per unit (RM-2); Residential Multifamily, 3,000 square feet of land per unit (RM-3); Residential Multifamily, 4,000 square feet of land per unit (RM-4); Parks, Recreation and Open Space (PR); and Public Facility (PF).

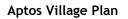
The existing Historic Resource (-L) Combining District will remain on the properties housing the three historic structures. When and if the Apple Barn or Aptos Firehouse/VFW Hall are proposed to be moved, the future developers will be responsible for filing an application requesting that the new locations be rezoned to add the -L Combining District and the current locations have the -L designation removed.

RESIDENTIAL TRANSITIONAL AREA

Solely residential uses are allowed along the northern edge of the Village Core and on both sides of the existing Granite Way, opposite the Post Office, at densities consistent with the Residential Urban-High and Residential Urban-Medium land use designations.

Since land on the south side of Granite Way will be redesignated from commercial to exclusive residential use, future developers will be required to provide 40% of the resulting residential units as affordable units, pursuant to Chapter 17.10 of the County Code. Inclusionary housing requirements can be met by dispersing the units throughout the Village Core area.

Figures 30 and 31 illustrate proposed General Plan and zoning changes to implement this Plan.



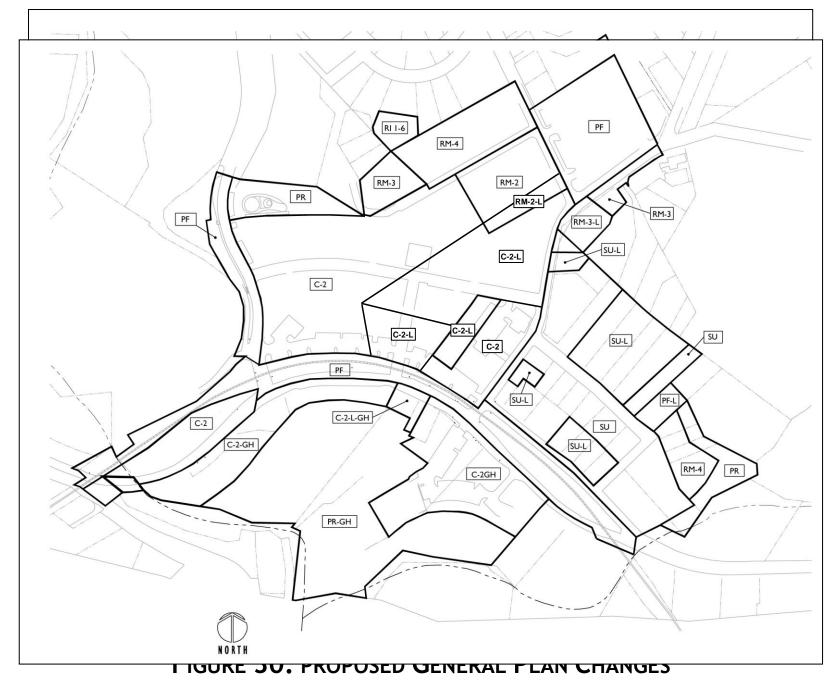


FIGURE 31: PROPOSED REZONINGS

RECOMMENDED FEATURES OF A PLANNED UNIT DEVELOPMENT (PUD)

One of the advantages of a Planned Unit Development (PUD) is that it allows the County to define a portion of the community that, because of unique attributes, warrants creating special development standards, permit processes, and financing structures that are different than those that generally govern development throughout the rest of the County. In the case of Aptos Village, the mixed use nature of the Village Core, the desire to create a more "Main Street" feel to the area, and the goal to manage the development and ultimate uses in an integrated fashion, makes a strong case for use of a PUD to guide new and existing development in the Village Core. The PUD also provides the developers more certainty with regard to development standards, enabling them to make the long-term investment in infrastructure that will serve both future and existing uses.

Key features to be addressed in the PUD include:

- Ensuring that development of any properties in the Village Core cannot occur without adherence to this Plan;
- Defining preferred uses for existing as well as future buildings;
- Defining allowed special building, zoning and parking standards for any future development;
- Establishing use standards to ensure that new commercial uses are properly scaled for the proposed parking;
- Establishing building scale standards to ensure that they are compatible with the character of the Village;
- Creating standards for protection of historic structures;

- Ensuring that new buildings adjacent to the Apple Barn building are architecturally compatible with the Apple Barn.
- Ensuring that the size and location of the Village Common and active public recreational use area occur, consistent with the Plan;
- Formalizing infrastructure requirements and financing responsibilities;
- Establishing potential infrastructure and private development phasing;
- Establishing a method for financing the maintenance of private and quasi-public facilities; and
- Providing the developer(s) with surety of allowed building sizes and uses.

POSSIBLE TIMEFRAME FOR ACTION

It is recommended that Planning Department staff bring this Plan, the recommended land use and rezoning changes to the Board of Supervisors for review and adoption concurrently. Actions on these elements will require formal public hearings and are anticipated to be completed in early 2010. The remaining timeframe for implementation of the parcel reconfiguration, adoption of the Planned Unit Development, infrastructure and private development will be driven by the landowners in the area.

Developer actions and timing will be driven by available financing and market conditions to construct the required infrastructure and private development projects as well as a cooperative working relationship among affected property owners. To the extent that improvements are phased over a number of years, the PUD will need to develop a thoughtful plan for phasing infrastructure with private developments.